Appendix 1 Amendment Documentation - undated

Planning and Environment Act 1987

# MELTON PLANNING SCHEME AMENDMENT C198

## **EXPLANATORY REPORT**

#### Who is the planning authority?

This Amendment has been prepared by the Melton City Council which is the planning authority for this Amendment.

The Amendment has been made at the request of Melton City Council.

#### Land affected by the Amendment

The Amendment applies to the following properties:

- Brooklyn Road, Melton South (on the railway reserve, part of 2-98 Staughton Street)
- · 325 Clarkes Road, Brookfield
- 2-6 Sherwin Court, 2 Killarney Drive, 2a Sherwin Court, Melton
- 430-458 Exford Road, Weir Views
- 398-428 Exford Road, Weir Views
- 660A Beattys Road, Bonnie Brook
- 1267-1289 Beattys Road, Grangefields
- . Beattys Road, crossing of Kororoit Creek, Aintree
- 687 Hopkins Road, Truganina

A mapping reference table is attached at Attachment 1 to this Explanatory Report.

#### What the Amendment does

The Amendment proposes to implement the findings of the *City of Melton Heritage Assessments Project 2018*, to add the following nine places to the Schedule to the Heritage Overlay and the associated Heritage Overlay mapping:

The Amendment will:

- 1. Amend the Schedule to Clause 43.01 to rearrange the current heritage places in numerical order
- Amend the Schedule to Clause 43.01 to include the following heritage places on a permanent basis as follows:
  - HO129 at 398-428 Exford Road, Weir Views
  - HO130 at 430-458 Exford Road, Weir Views
  - HO131 at Brooklyn Road, Melton South (on the railway reserve, part of 2-98 Staughton Street)
  - HO132 at 325 Clarkes Road, Brookfield
  - HO133 at 2-6 Sherwin Court, 2 Killarney Drive, 2a Sherwin Court, Melton
  - · HO134 at 660A Beattys Road, Bonnie Brook

Appendix 1 Amendment Documentation - undated

- · HO135 at 1267-1289 Beattys Road, Grangefields
- HO136 at Beattys Road, crossing of Kororoit Creek, Aintree
- HO137 at 687 Hopkins Road, Truganina
- 3. Amend Planning Scheme Maps as follows:
  - 7HO to include HO131 and HO132
  - 8HO to include HO133
  - · 9HO to include HO134, HO135 and HO136
  - 12HO to include HO129 and HO130
  - 13HO to include HO137
- Amend the Schedule to Clause 72.04 to incorporate the City of Melton Heritage Assessments Project 2018: Statements of Significance.

#### Strategic assessment of the Amendment

#### Why is the Amendment required?

In accordance with the Planning Policy Framework (PPF), it is State policy to ensure the conservation of heritage significant places. To do this, places, buildings and objects must be identified, assessed and documented as places of natural and cultural heritage significance, as a basis for their inclusion in Victorian planning schemes.

The Amendment is required to protect nine heritage places within the urban growth boundary that are deemed to be the heritage places most at-risk of being lost due to development pressure. Including these places in the Schedule to the Heritage Overlay, and incorporating the statements of significance will formally recognise the heritage value of the properties, and the impact that proposed development may have upon them, should Council receive any development proposals for the subject properties.

The Amendment will ensure that a planning permit is required for demolition and a range of buildings and works to ensure the heritage significance is protected. Any proposal will then be able to be assessed by council having regard to the purpose and decision guidelines of the Heritage Overlay and council's local heritage policy contained at Clause 22.01 of the Melton Planning Scheme.

Various structural improvements were made to the Schedule to the Heritage Overlay as part of Amendment VC148. These changes enable a statement of significance to be listed and incorporated to assist decision making.

The Amendment makes use of these new provisions by listing the Statement of Significance for the site in the Schedule to the Heritage Overlay and incorporating the document in the Schedule to Clause 72.04. The Amendment reorders the Schedule to the Heritage Overlay chronologically by HO reference and includes recently created new suburb names.

#### How does the Amendment implement the objectives of planning in Victoria?

The Amendment implements the following objectives for planning in Victoria as outlined in section 4 of the *Planning and Environment Act 1987*:

- To provide for the fair, orderly, economic and sustainable use, and development of land.
- To conserve and enhance those buildings, areas or other places which are of scientific, aesthetic, architectural or historical interest, or otherwise of special cultural value.
- To balance the present and future interests of all Victorians.
- To secure a pleasant, efficient and safe working, living and recreational environmental for all Victorians and visitors to Victoria
- To facilitate development in accordance with the objectives outlined above.

The Amendment implements these objectives by applying the Heritage Overlay to the nine places to protect the significant heritage in the City of Melton.

Appendix 1 Amendment Documentation - undated

#### How does the Amendment address any environmental, social and economic effects?

Conservation of the heritage places is likely to increase the attractiveness of the future residential communities that are planned to surround them and contribute to the future character of the area.

The Amendment will have a positive social impact on the municipality, as the community values local heritage and it plays an important role in defining local identity and a sense of place.

The Amendment is not expected to have any adverse environmental or economic effects.

#### Does the Amendment address relevant bushfire risk?

This Amendment does not impact upon bushfire risk.

# Does the Amendment comply with the requirements of any Minister's Direction applicable to the Amendment?

#### Ministerial Direction No.9 - Metropolitan Strategy

The Amendment is consistent with the Metropolitan Strategy, *Plan Melbourne*, particularly Direction 4.4 to 'respect Melbourne's heritage as we build for the future' and its Policy 4.4.1 which recognises the 'value of heritage when managing growth and change.'

#### Ministerial Direction No.11 – Strategic Assessment of Amendments

The requirements of this direction have been followed in the preparation of this Amendment.

#### Ministerial Direction - The Form and Content of Planning Schemes

The Amendment is consistent with the Ministerial Direction on the Form and Content of Planning Schemes under Section 12(2)(a) of the *Planning and Environment Act 1987.* 

# How does the Amendment support or implement the Planning Policy Framework and any adopted State policy?

The Amendment supports the Planning Policy Framework at Clause 15 (Built Environment and Heritage) and Clause 15.03-1S (Heritage Conservation).

#### Objective

To ensure the conservation of places of heritage significance.

#### Strategies

- Identify, assess and document places of natural and cultural heritage significance as a basis for their inclusion in the planning scheme.
- Provide for the conservation and enhancement of those places that are of aesthetic, archaeological, architectural, cultural, scientific or social significance.
- Encourage appropriate development that respects places with identified heritage values.
- Retain those elements that contribute to the importance of the heritage place.
- Encourage the conservation and restoration of contributory elements of a heritage place.
   Ensure an appropriate setting and context for heritage places is maintained or enhanced

In particular, the Amendment supports the objective 'to ensure the conservation of places of heritage significance' and responds to its strategy to 'identify, assess and document places of natural and cultural heritage significance as a basis for their inclusion in the planning scheme.'

Appendix 1 Amendment Documentation - undated

# How does the Amendment support or implement the Local Planning Policy Framework, and specifically the Municipal Strategic Statement?

The Amendment supports the Municipal Strategic Statement objective of Clause 21.03 'to protect and enhance areas of environmental, historical and cultural significance and sensitivity.'

#### How does the Amendment support or implement the Municipal Planning Strategy?

The Melton Planning Scheme does not contain a Municipal Planning Strategy.

#### Does the Amendment make proper use of the Victoria Planning Provisions?

The Amendment makes proper use of the Victorian Planning Provisions through the schedule to the Heritage Overlay at Clause 43.01. The Heritage Overlay is the most appropriate tool to 'conserve and enhance heritage places of natural or cultural significance' and to 'ensure that development does not adversely affect the significance of heritage places.'

#### How does the Amendment address the views of any relevant agency?

The views of DELWP were sought in the preparation of this Amendment and views of relevant agencies will be considered through the public exhibition stage of the Amendment process.

#### Does the Amendment address relevant requirements of the Transport Integration Act 2010?

The requirements of the Transport Integration Act 2010 are not relevant to this Amendment.

#### Resource and administrative costs

The Amendment will increase the number of sites subject to the provisions of the Heritage Overlay, therefore potentially resulting in more planning applications. The anticipated increase in planning applications is not expected to have a significant impact on resourcing and administrative costs.

#### Where you may inspect this Amendment

The Amendment is available for public inspection, free of charge, at Melton City Council's website at <a href="https://www.melton.vic.gov.au/planningschemeamendments">www.melton.vic.gov.au/planningschemeamendments</a>.

The Amendment can also be inspected free of charge at the Department of Environment, Land, Water and Planning website at <a href="www.planning.vic.gov.au/public-inspection.">www.planning.vic.gov.au/public-inspection.</a>

#### Submissions

Any person who may be affected by the Amendment may make a submission to the planning authority. Submissions about the Amendment must be received by Tuesday 21 July 2020.

A submission must be sent to:

Manager City Design, Strategy and Environment Melton City Council PO Box 21 MELTON VIC 3337

## Panel hearing dates

In accordance with clause 4(2) of Ministerial Direction No.15 the following panel hearing dates have been set for this Amendment:

- directions hearing: Week of 26 October 2020
- panel hearing: Week of 30 November 2020

Item 12.15 Amendment C198 to the Melton Planning Scheme - City of Melton Heritage Assessments Project 2018
Appendix 1 Amendment Documentation - undated

## ATTACHMENT 1 - Mapping reference table

Location	Land /Area Affected	Mapping Reference
398-428 Exford Road, Weir Views	None.	Melton C198 002hoMap12 Exhibition
430-458 Exford Road, Weir Views	None.	Melton C198 002hoMap12 Exhibition
Brooklyn Road, Melton South (on the railway reserve, part of 2- 98 Staughton Street)	None.	Melton C198 005hoMap07 Exhibition
325 Clarkes Road, Brookfield	None.	Melton C198 003hoMap07 Exhibition
2-6 Sherwin Court, 2 Killarney Drive, 2a Sherwin Court, Melton	None.	Melton C198 006hoMap08 Exhibition
660A Beattys Road, Bonnie Brook	None.	Melton C198 004hoMap09 Exhibition
1267-1289 Beattys Road, Grangefields	None.	Melton C198 007hoMap09 Exhibition
Beattys Road, crossing of Kororoit Creek, Aintree	None.	Melton C198 004hoMap09 Exhibition
687 Hopkins Road, Truganina	None.	Melton C198 001hoMap13 Exhibition

Appendix 1 Amendment Documentation - undated

Planning and Environment Act 1987

#### **MELTON PLANNING SCHEME**

#### **AMENDMENT C198**

#### **INSTRUCTION SHEET**

The planning authority for this amendment is the Melton City Council.

The Melton Planning Scheme is amended as follows:

#### **Planning Scheme Maps**

The Planning Scheme Maps are amended by a total of 7 attached maps.

### Overlay Maps

 Amend Planning Scheme Map Nos. 7HO, 8HO, 9HO, 12HO and 13HO in the manner shown on the 7 attached maps marked "Melton Planning Scheme, Amendment C198".

#### **Planning Scheme Ordinance**

The Planning Scheme Ordinance is amended as follows:

- In Overlays Clause 43.01, replace Schedule 43.01 with a new Schedule 43.01 in the form of the attached document.
- In Operational Provisions Clause 72.04, replace Schedule 72.04 with a new Schedule 72.04 in the form of the attached document.

End of document

MELTON PLANNING SCHEME

SCHEDULE TO CLAUSE 43.01 HERITAGE OVERLAY

Application requirements

**1.0** 24/04/2019 C199melt

Item 12.15 Amendment C198 to the Melton Planning Scheme - City of Melton Heritage Assessments Project 2018
Appendix 1 Amendment Documentation - undated

2198meltThe requirements (	LC188moltThe requirements of this overlay apply to both the heritage place and its associated land.	itage place a	nd its associ	ated land.					_
PS Map Ref	Heritage Place	External Paint Controls Apply?	Internal Alteration Controls Apply?	Tree Controls Apply?	Outbuildings or fences not exempt under Clause	Included on the Victorian Heritage Register under the Heritage Act	Prohibited uses permitted?	Name of Incorporated Plan under Clause 43.01-2	Aborigina heritage place?
BrookfieldHO1	Eynesbury Eynesbury Road and Springhill Road, Eynesbury					Yes Ref No H362	Yes	_	<u>م</u>
НО2	Exford Homestead Exford Road, Weir Views					Yes Ref No H316	Yes		No No
НОЗ	Strathtulloh 1402-1600 Greigs Road, Strathtulloh			-		Yes Ref No H317	Yes		No No
H04	Deanside Homestead Complex 96-103 Reed Court, Deanside		,			Yes Ref No H810	Yes		9 N
H <del>091</del> HO5	CJ Metrose Memorial Caim-Christ (Anglican) Church 398-446 Clarkes Read2-4 Unitt Street, Melton The heritage place is a stone caim and the land around the caim for a distance of five metros, on the east-bank of Amolds Greek, opposite CJ Melrose Memorial Reservethe	2	9	2	<u>۷</u>	2	8		<u>2</u>
								Page 1 of 39	

Page 2 of 39

Item 12.15 Amendment C198 to the Melton Planning Scheme - City of Melton Heritage Assessments Project 2018

Appendix 1 Amendment Documentation - undated

heritage place? 9 9 9 9 9 Incorporated Plan under Name of Clause 43.01-2 Prohibited uses permitted? Yes Yes Yes ô ô ô Included on Heritage Act 2017? the Victorian Yes Ref No Yes Ref No Yes Ref No under the H2327 H1658 H1933 S ô ô Outbuildings or fences Clause exempt 43.01-4 under Yes Yes ô Tree Controls Apply? Yes Yes Yes Alteration Controls nternal Apply? S ô ô Paint Controls External 2 S S The heritage place is the house and the parkland setting, the memorial gates and the cypress tree by cowbail, pepper tree by memorial, avenue of gums and gum in former Christ Church Sunday school hall, metal bell tower and stained glass windows The heritage place is the bluestone chapel and brick church hall. Railway Viaduct over Melton Reservoir Disused section of the Western Highway, Melton West and Brookfield Beattys Road and 1992-2106 Western 477-569 Bensons Road, Toolern Vale In the Willows Historical Park, 76-82 Brookfield, Weir Views and Exford Bridge over Djerriwarrh Creek Presbyterian Church Reserve Road, Melton 'Lynuilg' Homestead Yuille Street, Melton Highway, Aintree northwest corner. of former church. Heritage Place Rockbank Inn 'The Willows' Caroline SpringsH06 PS Map Ref HO10 H013 60H H08 10

Page 3 of 39

Item 12.15 Amendment C198 to the Melton Planning Scheme - City of Melton Heritage Assessments Project 2018

Appendix 1 Amendment Documentation - undated

heritage place? 9 ዖ 9 9 ዖ Incorporated Plan under Name of Clause 43.01-2 Prohibited uses permitted? Yes Yes Yes Yes Yes Included on Heritage Act 2017? the Victorian under the 2 õ ô ž ô Outbuildings or fences Clause 43.01-4 exempt under Yes Yes Yes S ô Tree Controls Apply? Yes Yes Yes õ ž Alteration Controls nternal Apply? ô 9 S ô ô Yes – homestead and stable/dairy Paint Controls External 2 ô ô õ dry pig The heritage place is the house, hipped outbuilding, draughthorse stabling, underground tank, milking/shearing shed and Canary Island Palms nearby the main The heritage place is the house, garden setting of cypress, peppercorn and other exotics and stables. The heritage place is the timber cottage, remnant front fence and four Italian cypresses. 152-176 Chapmans Road, Toolern Vale The heritage place is the stone house, stone walls, stables, dairy, fowl house, pen and Norfolk Island pines at the entrance to the homestead. 691-801 Bulmans Road, Toolern Vale 546-570 Blackhill Road, Toolern Vale 518-610 Blackhill Road, Toolern Vale 2-200 Porteous Road, Toolem Vale The heritage place is the house. The heritage place is the house. House 'Angus Downs' Paine's Cottage Heritage Place 'Melton Park' 'Glencoe' house. House PS Map Ref

H015

H016

H017

HO18

H014

Page 4 of 39

Item 12.15 Amendment C198 to the Melton Planning Scheme - City of Melton Heritage Assessments Project 2018

Appendix 1 Amendment Documentation - undated

heritage place? 9 9 9 운 Incorporated Plan under Name of Clause 43.01-2 Prohibited uses permitted? Yes Yes Yes Yes S Heritage Act 2017? Included on the Victorian under the S 2 ô ž S exempt Clause 43.01-4 under Yes Yes Yes Yes ŝ Tree Controls Apply? Yes ô õ õ ŝ Alteration Controls Apply? ô 9 N ô ô 원 Paint Controls External Yes S 2 S Old Rockbank Middle Road (Cobblestone The heritage place is a cobblestone readthe memorial and the land around the readmemorial for a distance of five metres. The heritage place is the main Federation house, former coach house/stables and the Inter-war Bungalow cottage. The heritage place is the former dairy and rubble walls. The heritage place is the house, dry stone walls and mature conifers. 2203 Diggers Rest-Coimdai Road, Toolern Vale In Reserve, The Bridges off Diggers Rest-Coimadai Road, Toolern Vale The heritage place is the house, and two outbuildings. 2389-2485 Diggers Rest-Coimadai Road 1558-1672 Diggers Rest-Coimdai Road, Toolern Vale 1397 Diggers Rest- Coimadai Road, Toolern Vale Former Condons Dairy Road)War Memorial Cornwall Park Stud House 'Kuloomba' Heritage Place 'Toolern Park' Diggers Rest PS Map Ref HO109HO23 HO19 HO20 H022 H021

Page 5 of 39

Item 12.15 Amendment C198 to the Melton Planning Scheme - City of Melton Heritage Assessments Project 2018

9

Appendix 1 Amendment Documentation - undated

H024

H025

H026

H027

heritage place? 9 9 9 9 Incorporated Plan under Name of Clause 43.01-2 Prohibited uses permitted? Yes Yes Yes Yes S Heritage Act 2017? Included on the Victorian under the Register S 2 ž ž ž Outbuildings Clause exempt 43.01-4 under Yes Yes S ž ž Tree Controls Apply? Yes Yes Yes ô õ Alteration Controls Apply? ô 2 ž S ô dairy) and stone ruins Yes - brick Paint Controls External garage (former Yes Yes 2 2 The heritage place is the house, cottage, stone ruin, underground tank, brick garage and potential archaeological remains. The heritage place is the house and immediate garden setting and the two Canary Island Palm trees at the front of the 1229-1279 Gisborne- Melton Road, Toolern 1618 Gisborne-Melton Road, Toolern Vale 310 - 360 Gisborne-Melton Road, Toolern Vale 687-777 Gisborne - Melton Road, Toolern Vale The heritage place is the stone ruin and peppercorn tree. The heritage place is the house and rendered brick outbuilding and the 1374 - 1404 Gisborne-Melton Road, Toolern Vale immediate setting of cypress trees The heritage place is the house. Ruin 'McIntosh Cottage' House & Outbuilding House 'Creighton' Farm Complex Heritage Place House PS Map Ref

MELTON PLANNING SCHEME

H028

Page 6 of 39

Item 12.15 Amendment C198 to the Melton Planning Scheme - City of Melton Heritage Assessments Project 2018

Appendix 1 Amendment Documentation - undated

heritage place? 은 9 9 9 9 Incorporated Plan under Name of Clause 43.01-2 Prohibited uses permitted? Yes Yes Yes ô ô Heritage Act 2017? Included on the Victorian under the ô ô ž ž ô Outbuildings exempt 43.01-4 Clause under Yes Yes S ô ô Tree Controls Apply? Yes Yes Yes ô S Alteration Controls nternal Apply? ô ô S å ô Yes - brick stables, stone cottages and shed Paint Controls External Yes Yes 9 ô The heritage place is the house, stables, timber shed, underground tank, shearing shed, two stone cottages, cattle yards and the immediate setting of Monterey cypresses along the drive, conifers and palm in main house garden, the Algerian Oaks, Bunya Bunya Pine, Osage Orange and English Elms. 575-685 Gisborne- Melton Road, Toolern 766-858 Gisborne-Melton Road, Toolern Vale 779-859 Gisborne-Melton Road, Toolern Vale The heritage place is the dry stone wall dam, terraces, remains of the irrigation system and orchard trees. The heritage place is the stone cottage. The heritage place is the house and bird-watchers cabin. The heritage place is the stone ruin. 78-132 Hoggs Road, Toolern Vale Former 'Yangardook' Cottage 163 Hjorths Road, Toolern Vale Ruin 'The Elms' Heritage Place Hjorth's Farm 'Glen Elgin' 'Norwood' PS Map Ref H029 H030 H033 H032 H031

Page 7 of 39

Item 12.15 Amendment C198 to the Melton Planning Scheme - City of Melton Heritage Assessments Project 2018

Appendix 1 Amendment Documentation - undated

heritage place? 9 2 9 9 9 Incorporated Plan under Name of Clause 43.01-2 Prohibited uses permitted? Yes Yes Yes Yes Yes Included on the Victorian Heritage Act under the 2017? ž ô ô ô ô Outbuildings or fences exempt 43.01-4 Clause under Yes Yes Yes Yes ô Tree Controls Apply? Yes Yes S õ 2 Alteration Controls Apply? ô ô S S S Yes -random rubble walls Yes -the bluestone portions of homestead Paint Controls External the S S 9 The heritage place is the stone house, dry stone walls, the old pine garden and driveway plantings, the Aleppo pine at the front gate, the Hawthorn plantings, and the old pear and pine trees near the original homestead site. The heritage place is the house, outbuildings, garden setting of palm, eucalypt, and peppercorn trees in front of house, isolated oak tree near creek, and The heritage place is the house and former The heritage place is the house, shearing shed and stable. 117-125 McPhersons Road, Toolern Vale remnant conifers near house, dry stone The heritage place is the stone cottage 847-1071 Blackhill Road, Toolern Vale 189-193 Blackhill Road, Toolern Vale 783-829 Blackhill Road, Toolern Vale **Diggers Rest**1260-1398 Diggers Rest-Coimdai Road, Toolern Vale 'Wattle Grove' House & Shed 'Pinewood' Homestead House & Bullock Track Bullock track remains. walls and dams. Stone Cottage Heritage Place 'Greenhills' PS Map Ref H035 H036 H038 H039 H037

Page 8 of 39

Item 12.15 Amendment C198 to the Melton Planning Scheme - City of Melton Heritage Assessments
Project 2018
Appendix 1 Amendment Documentation - undated

PS Map Ref	Heritage Place	External Paint Controls Apply?	Internal Alteration Controls Apply?	Tree Controls Apply?	Outsuidings or fences not exempt under Clause	Included on the Victorian Heritage Register under the Heritage Act	Prohibited uses permitted?	Name of Incorporated Plan under Clause 43.01-2	Aborigina heritage place?
НО40	Plumpton Hare Enclosure 847-1071 Blackhill Road, Toolem Vale The heritage place is the remains of an enclosure made of dry stone walls and the land around the enclosure for a distance of five metres including the old eucalyptus in the enclosure.	<u>0</u>	° N	Yes	<sup>o</sup>	°Z	° 2	1	0 <sub>N</sub>
H041	Aitken's Gap Pine Avenue Calder Freeway, Diggers Rest The heritage place is the avenue of Monterey Pine trees along the Freeway and a distance of five metres beyond their canopy.	<u>8</u>	<u>0</u>	Yes	o Z	S 2	<u>0</u>	_	0 _
H042	Diggers Rest Railway Station & Platforms Calder Highway-, Diggers Rest The heritage place is the railway station and the bluestone platform.	Yes	<u>0</u>	0 2	ON.	O Z	O <sub>N</sub>	_	0 
HO45HO43	Sanger Grave The Diggers Rest Hotel 1286-1292 Calder Highway-1434-1466 Calder Highway-1434-1466 Calder Highway, Diggers Rest The heritage place is the brick monument and the land around the grave for a distance of five metreshotel, the wooden garage, remnant paving, oak tree and potential archaeological material.	<del>/68</del>	° Z	9	<del>No</del> Yes	Yes	9 <sub>2</sub>	Ne Yes	
HO44	Former Diggers Rest School 1290 Calder Highway, Diggers Rest	No	No	No	No	No	Yes	_	No _

Page 9 of 39

Item 12.15 Amendment C198 to the Melton Planning Scheme - City of Melton Heritage Assessments
Project 2018
Appendix 1 Amendment Documentation - undated

PS Map Ref	Heritage Place	External Paint Controls Apply?	Internal Alteration Controls Apply?	Tree Controls Apply?	Outsuicings or fences not exempt under Clause 43.01-4	Included on the Victorian Heritage Register under the Heritage Act	Prohibited uses permitted?	Name of Incorporated Plan under Clause 43.01-2	Aborigina heritage place?
	The heritage place is the former school house.								
H046H045	HouseSanger Grave 1376 - 1432 Calder Highway-1286-1292 Calder Highway, Diggers Rest The heritage place is the housebrick monument and the land around the grave for a distance of five metres.	NeYes	ON.	<sup>o</sup> N	O Z	<sup>o</sup> N	YesNo		° <b>Z</b>
H <del>043</del> H046	The Diggers Rest Hotel House 1434 1466 Calder Highway 1376-1432 Calder Highway, Diggers Rest The heritage place is the hotel, the wooden garage, remnant paving, oak tree and potential archaeological materialhouse.	°Z	No	<del>Yes</del> -No	<del>Yes-</del> No	0 N	Yes		° <b>Z</b>
НО47	House  2–180 Davis Road, Diggers Rest The heritage place is the house, front timber picket fence, front and side cypress, and other exotics and outbuildings to the west of driveway.	°Z	No	Yes	Yes	ON .	ON.		0 
HO48	Former Murphy Dam 209 - 247 Plumpton Road, Diggers Rest The heritage place is the dam, dry stone dam wall and dry stone walls around the gully.	°Z	O <sub>N</sub>	No	Yes	No	No		°N
HO49	Former Army Radio Station 107- 207 Diggers Rest-Coimadai Road-, Diggers Rest	OZ.	ON.	No	ON.	ON	Yes		oz _

Page 10 of 39

Item 12.15 Amendment C198 to the Melton Planning Scheme - City of Melton Heritage Assessments Project 2018
Appendix 1 Amendment Documentation - undated

PS Map Ref	Heritage Place	External Paint Controls Apply?	Internal Alteration Controls Apply?	Tree Controls Apply?	Outsuidings or fences not exempt under Clause 43.01-4	Included on the Victorian Heritage Register under the Heritage Act	Prohibited uses permitted?	Name of Incorporated Plan under Clause 43.01-2	Aborigina heritage place?
	The heritage place is the bow-roofed, WW II building.								
НО50	Former Clarke Dam 544-618 Diggers Rest-Coimadai Road, Diggers Rest The heritage place is the Dam and dry stone wall.	O <sub>Z</sub>	ON.	o Z	ON.	O <sub>Z</sub>	°Z		O <sub>N</sub>
HO49HO51	Cornwell Park StudArrunga 2389-2485 Diggers Rest Coimadai Read77-347 Holden Road, Plumpton The heritage place is the main-Federation house, former coach house/stables and the Inter-war Bungalow-cottagehouse and driveway trees of cypress and eucalyptus in three rows along the edge of the two driveways.	9 2	°N	\$	Yes	2	ON.	Yes	
НО52	House 932-1036 Holden Road-, Diggers Rest The heritage place is the house, scrolled metal gate and timber post and wire fence.	No	No	ON.	Yes	OZ.	Yes	_	0 _
НО53	Holden Road Dam 765-789 Holden Road, Plumpton The heritage place is the dry stone dam wall and dam.	No	ON.	No	No	No	°Z	-	No
H054	Bridge over Kororoit Creek Melton Highway, Plumpton The heritage place is the early masonry bridge.	Yes	°Z	No	ON.	ON .	O N	-	ON.

Item 12.15 Amendment C198 to the Melton Planning Scheme - City of Melton Heritage Assessments
Project 2018
Appendix 1 Amendment Documentation - undated

PS Map Ref	Heritage Place	External Paint Controls Apply?	Internal Alteration Controls Apply?	Tree Controls Apply?	Outpuidings or fences not exempt under Clause	Included on the Victorian Heritage Register under the Heritage Act	Prohibited uses	Name of Incorporated Plan under Clause 43.01-2	Aborigina heritage place?
НО55	House 974-1048 Melton Highway, Plumpton The heritage place is the house and dry stone wall and cypresses around house.	ON.	ON .	Yes	Yes	O <sub>N</sub>	Yes		No
HO56	Gollars Court 1366-1496 Melton Highway, Plumpton The heritage place is the house.	Yes	No	No	No	ON.	Yes	-	No
НО57	Norton Ruin 1912-1962 Melton Highway, Plumpton The heritage place is the stone ruin and dry stone walls to the north and west.	Yes	ON.	No	Yes	ON.	No	-	No
НО58	House 911-935 Melton Highway, Fraser Rise The heritage place is the house and boundary plantings of Monterey cypresses.	°Z	°N	Yes	ON.	ON.	Yes	-	ON.
НО59	Rocklands 211 MtMount Aiken Road, Diggers Rest The heritage place is the brick house and the dry stone wall in the former garden.	No	No	No	Yes	No No	Yes	_	0 _
09ОН	Mt-Mount Aiken Site and Ruin 740-794 MtMount Aitken Road, Diggers Rest The heritage place is the semi-ruinous stone building and the archaeological remains of former structures, including walls, tracks	Yes	0 N	Yes	Yes	O <sub>N</sub>	O <sub>N</sub>		<u>~</u>

Page 12 of 39

Item 12.15 Amendment C198 to the Melton Planning Scheme - City of Melton Heritage Assessments Project 2018
Appendix 1 Amendment Documentation - undated

PS Map Ref	Heritage Place	External Paint Controls Apply?	Internal Alteration Controls Apply?	Tree Controls Apply?	Outbuildings or fences not exempt under Clause	Included on the Victorian Heritage Register under the Heritage Act	Prohibited uses permitted?	Name of Incorporated Plan under Clause 43.01-2	Aborigina heritage place?
	and gardens and the conifer shelter plantings and any remnant garden plantings.								
<del>НО48</del> НО61	Former Murphy BamBluestone Cottage and Ruinous Timber dwelling 209 – 247 Plumpton Road 2-88 Mt Cottrell Road, Plumpton The heritage place is the dam, dry-stone dam wall andruinous timber building, stone cottage, dry stone walls around the guilly and Peppercom tree and gum tree adjacent to buildings.	9 2	<u>N</u>	<del>No</del> Yes	Yes	2	<del>No</del> Yes		<u> </u>
НО62	Mount Kororoit Homestead 2-88 Leakes Rd, Plumpton The heritage place is the house, timber outbuildings, shearing shed, dry stone walls and peppercorn and palm trees.	O <sub>N</sub>	8	, Yes	Yes	2	Yes		9
НО63	Plumpton Dam 412- 518 Plumpton Road, Diggers Rest The heritage place is the dam, dry stone dam wall and embankment.	<u>0</u>	o Z	O <sub>Z</sub>	ON.	No	O <sub>N</sub>	_	9 N
H064	'Plumpton Park' 412- 518 Plumpton Road, Diggers Rest The heritage place is the house and setting and cypress trees.	No	°Z	Yes	ON ON	No	Yes		0N
H065	Rocklands Dam 131-199 Townsings Rd, Diggers Rest	No	o <sub>N</sub>	ON.	o <sub>N</sub>	No	No		o N

Page 13 of 39

Item 12.15 Amendment C198 to the Melton Planning Scheme - City of Melton Heritage Assessments Project 2018

Appendix 1 Amendment Documentation - undated

heritage place? Incorporated Plan under Name of Clause 43.01-2 Prohibited uses permitted? YesNo Kes ₽ ₽ Heritage Act 2017? Included on the Victorian under the ₽ ₽ S ₽ Clause exempt under ₽ ₽ ŝ Tree Controls Apply? ₽ ₽ ž Alteration Controls Apply? 2 ₽ S ₽ Paint Controls Apply? External Xes X ₽ ₽ ô The heritage place is the dam and dry stone dam wall. 865 Exford RoadBridge Road, Melton South The heritage place is the former dairy and House at 344-384 Exford Road, Weir Views (SPI: 3\PS422772) Statement of 344-384 Exford Road, Weir Views (SPI The heritage place is the housebridge. Staughton Infant Grave Statement of Significance House Bridge over Toolern Creek 35A Astley Drive, Strathtulloh (SPI: RES2\PS422772) 430-458 Exford Road, Weir Views Statement of significance: Statement of significance: Staughton Infant Grave Former Dairy-&-Trees 30 & 35 Hickey Road Heritage Place Significance Interim control Interim control PS Map Ref HO101HO66 Expiry date: Expiry date: 15/04/2020 15/04/2020 Eynesbury 1 8 1 HO130 HO103

Page 14 of 39

Item 12.15 Amendment C198 to the Melton Planning Scheme - City of Melton Heritage Assessments Project 2018
Appendix 1 Amendment Documentation - undated

PS Map Ref	Heritage Place	External Paint Controls Apply?	Internal Alteration Controls Apply?	Tree Controls Apply?	Outxiidings or fences not exempt under Clause	Included on the Victorian Heritage Register under the Heritage Act	Prohibited uses permitted?	Name of Incorporated Plan under Clause 43.01-2	Aborigina heritage place?
Н <del>О10</del> 8НО68	Former BairyKippenross 4180 Exford Road429.455 Bulmans Road, Harkness The heritage place is the former dairyhouse, laundry, underground tank, avenue of Sugar Gums and dirveway.	Yes	9 <u>2</u>	<del>No</del> Yes	Ne Yes	9 2	Yes	-	<u>2</u>
660Н	Former Exford Shearing Shed 4182-1250 Exford Road The heritage place includes three concrete silos.	1	1	1	ì	Yes Ref No H2276	<del>Yes</del>		9
H0+	Eynesbury Eynesbury-Road and Springhill Road	1	1	,	,	Yes Ref No H362	Yes		<del>γ</del>
Kurunjang									_
H0125	Former Mowbray Gollege Patterson Gampus 102-112 Centenary Avenue	1	1	1	1	<del>Yes Ref No</del> H2319	<del>Yes</del>		₽
Melton									_
69ОН	Melton Cemetery Centenary Avenue-, Melton The heritage place is the Melton Cemetery, the Sheoaks and Monterey pines.	N N	δ <sub>0</sub>	Yes	<sub>Q</sub>	ON.	O <sub>N</sub>	Melton Cemetery Incorporated Plan	0 
НО70	Darlingsford Barn 13~15 Darlingsford Boulevard-, Melton The heritage place is the former barn.	Yes	9V	OZ.	ON.	ON.	Yes		0 

Page 15 of 39

Item 12.15 Amendment C198 to the Melton Planning Scheme - City of Melton Heritage Assessments Project 2018

Appendix 1 Amendment Documentation - undated

heritage place? 2\_ 9 웃 Incorporated Plan under Name of Clause 43.01-2 Prohibited uses permitted? **Ne**Yes **Ne**Yes Yes Yes \$ ₽ Heritage Act 2017? Included on the Victorian Register under the ₽ ₽ S ô ô S exempt 43.01-4 Clause under Ne Yes ₽ ₽ ô ô ô Tree Controls Apply? Yes ₽ ₽ S ž ž Alteration Controls Apply? ₽ ₽ 9 ô ô S Paint Controls Apply? External YesNo YesNo Xes Xes <del>Kes</del> S Former Mechanics Institute Melton South State School No. 3717 The heritage place is the former Mechanics institute interwar brick school building. amppost and the land around the memorial The heritage place is the two memorials 232-238 High Street34-46 Exford Road, 323-329 High Street54-56 Exford Road 237 High Street2 Exford Road, Melton South The heritage place is the former court house. Former Melton CourthouseHouse The heritage place is the memorial The heritage place is the house. for a distance of five metres. 'Raglan's Cottage'House distance of five metres. Staughton Memorial Walnut TreeParklea Heritage Place War Memorial Melton South Melton South High Street High Street PS Map Ref HO83H072 HO76H073 H079H071 HO80H074 <del>1</del>24 H078

Page 16 of 39

Item 12.15 Amendment C198 to the Melton Planning Scheme - City of Melton Heritage Assessments
Project 2018
Appendix 1 Amendment Documentation - undated

PS Map Ref	Heritage Place	External Paint Controls Apply?	Internal Alteration Controls Apply?	Tree Controls Apply?	Outbuicings or fences not exempt under Clause	Included on the Victorian Heritage Register under the Heritage Act	Prohibited uses permitted?	Name of Incorporated Plan under Clause 43.01-2	Aborigina heritage place?
	Abey Road, Cobblebank Abey Road, Cobblebank The heritage place is the tree and the land beneath the canopy for a distance of five metreshouse, driveway, the peppercon trees flanking driving and cypress trees nearby the house, two farm outbuildings and the immediate setting.								
H075	Former Melton Reservoir In Hannah Watts Park, High Street, Melton The heritage place is the reservoir pond and a bluestone inlet on Toolern Creek.	No	No	O Z	No	O <sub>Z</sub>	O <sub>N</sub>	_	ON.
НО76	Former Melton Courthouse 323-329 High Street, Melton The heritage place is the former court house.	Yes	ON.	No	°N	No	Yes		No
НО84НО77	Goronation TreeWar Memorial In Hannah Watts Park, High Street, Melton The heritage place is the treetwo memorials and the land beneath the canopyaround the memorials for a distance of five metres.	NeYes	ON.	YesNo	ON.	ON.	ON.		<u> </u>
H <del>07</del>	'The Willows! In the Willows Historical Park, 76–82 Reserve Road The heritage place is the house and the parkland setting, the memorial gates and the cypress tree by cowball, pepper tree by memorial, avenue of gums and gum in northwest cornes.	<del>0</del>	₩	Yes	Yes	<del>9</del>	<del>Yes</del>		\$

Page 17 of 39

Item 12.15 Amendment C198 to the Melton Planning Scheme - City of Melton Heritage Assessments
Project 2018
Appendix 1 Amendment Documentation - undated

PS Map Ref	Heritage Place	External Paint Controls Apply?	Internal Alteration Controls Apply?	Tree Controls Apply?	Outsuidings or fences not exempt under Clause	Included on the Victorian Heritage Register under the Heritage Act	Prohibited uses permitted?	Name of Incorporated Plan under Clause 43.01-2	Aborigina heritage place?
НО85	* <del>Dunvagen*</del> In the Willows Historical Park, 68-74 Reserve Road The heritage place is the house.	<del>Yes</del>	₩9	9∤	₩	<del>V</del>	Yes	1	9
НО86	*Maes-Cottage* In the Willows-Historical Park, 68-74 Reserve-Road The heritage place is the house:	Ne Per	₩ •	₩	N <del>o</del>	N <sub>O</sub>	Yes	1	9
НО89	House 'Balmoral Farm' 2120 - 2224 Melton Highway The heritage place is the house and underground tank.	₩	<del>N</del> 0	₩	<del>Yes</del>	N <sub>O</sub>	Yes	1	₽
H084	Metton Weir, over Toolern Greek Nixon Street The heritage place is the weir and road causeway.	<del>9</del>	9	₩	₩	<del>0</del> 4	<del>0</del> ₹	1	<u>\$</u>
H <del>O87</del> HO78	HouseStaughton Memorial 32 O'Neils RoadHigh Street, Melton The heritage place is the housememorial lamppost and the land around the memorial for a distance of five metres.	<del>No</del> Yes	8	<u>8</u>	<u>0</u>	<u>0</u>	<del>Yes</del> No	,	<u> </u>
НО88НО79	Former Wesleyan Methodist ChurchMechanics Institute 66-76 Palmerston Street-232-238 High Street, Melton	Yes	9 2	NO N	ON.	O <sub>Z</sub>	Yes	,	<u> </u>

Page 18 of 39

Item 12.15 Amendment C198 to the Melton Planning Scheme - City of Melton Heritage Assessments Project 2018

Appendix 1 Amendment Documentation - undated

heritage place? 9 Incorporated Plan under Name of Clause 43.01-2 Prohibited uses permitted? <del>Kes</del> Xes Yes <del>/es</del> S ô Heritage Act 2017? Included on the Victorian under the ₽ ₽ S ₽ S Clause exempt 43.01-4 under ₽ ₽ ô ŝ Tree Controls Apply? **Ne**Yes Yes ₽ ₽ Alteration Controls ₽ ₽ ô ₽ S Paint Controls Apply? External ¥es \*es S ž The heritage place is the former church and immediate setting Mechanics Institute. The heritage place is the former Christ Church Sunday school hall, metal bell tower and stained glass windows of former churchtree and the land beneath the canopy for a distance of five metres. The heritage place is the house and front 2-4 Unittln front of Civic Centre, High Street St. Dominies Roman Catholic Church YuilleIn Hannah Watts Park, High Street, The heritage place is the former church. Presbyterian ChurchCoronation Tree Christ (Anglican) ChurchWalnut Tree Melton State School No. 430 160 Station Road Heritage Place Smith Street **Unitt Street** PS Map Ref HO5H080 HO6H081 9601 H092

Page 19 of 39

Item 12.15 Amendment C198 to the Melton Planning Scheme - City of Melton Heritage Assessments Project 2018

Appendix 1 Amendment Documentation - undated

heritage place? ž ۶ 9 Incorporated Plan under Name of Clause 43.01-2 YesNo Prohibited uses permitted? Yes S 운 S Included on the Victorian Heritage Act under the ô S S Outbuildings Clause exempt 43.01-4 under YesNo Yes S ô Tree Controls Apply? Yes S S S Alteration Controls Internal Apply? S ô ô ô Paint Controls External /es Yes S ô The heritage place is the graves, former roadways, dairy tree and small fig tree associated with a former house and potential archaeological sites located on the golf course. The heritage place is the bluestone chapel 148-200 Abey Road-237 High Street, Melton The heritage place is the house, driveway, eypress trees nearby the house, two farm BridgeMelton Weir, over Toolern Creek beneath the canopy for a distance of five The heritage place is the bridgeweir and outbuildings and the immediate setting. and brick church halltree and the land Yuille Street and Melton Valley Drive, In the Willows Historical Park, 68-74 Bridge Road Nixon Street, Melton The heritage place is the house. Melton Valley Golf Course Parklea 'Raglan's Cottage' Reserve Road, Melton road causeway. Heritage Place 'Dunvagen' Melton South PS Map Ref HO74H083 HO66H084 H085 H082

Page 20 of 39

Item 12.15 Amendment C198 to the Melton Planning Scheme - City of Melton Heritage Assessments Project 2018

Appendix 1 Amendment Documentation - undated

heritage place? 2\_ 2 Incorporated Plan under Name of Clause 43.01-2 Prohibited uses permitted? Yes Yes Yes Yes Yes <del>(es</del> Included on the Victorian Heritage Act Yes Ref No H316 Yes-Ref No under the Register H347 ô ô S S exempt Clause <del>No</del>Yes under 2 P ŝ ô ô Tree Controls Apply? o P ô ž ŝ S Alteration Controls Apply? ş S S ô S Paint Controls External Yes S S S Melton South State School No. 3747Former Wesleyan Methodist Church The heritage place is the interwar brick school buildingformer church and immediate Exford HomesteadSt. Dominics Roman Catholic Church 34-46 Exford Road66-76 Palmerston Street The heritage place is the station building, Exford RoadSmith Street, Melton The heritage place is the former church 2 Exford Road32 O'Neils Road, Melton Brooklyn Roadin the Willows Historical Park, 68-74 Reserve Road, Melton 54-56 Exford Road2120 - 2224 Melton Melton-South Railway-Station 'Macs The heritage place is the house and underground tank. and platformshouse. The heritage place is the house. House 'Balmoral Farm' 1402-1600 Greigs Road Highway, Melton Heritage Place Strathtulloh House PS Map Ref 980H<del>260H</del> H071H088 HO73H089 H072H087 HO2H090 \$

Page 21 of 39

Item 12.15 Amendment C198 to the Melton Planning Scheme - City of Melton Heritage Assessments Project 2018

Appendix 1 Amendment Documentation - undated

heritage place? 9 ž ž Incorporated Plan under Name of Clause 43.01-2 Prohibited uses permitted? Yes Yes Yes S ô Included on the Victorian Heritage Act Yes Ref-No H2327 under the 2017? ž 운 운 ဥ Outbuildings exempt Clause 43.01-4 under 2 Yes ô ŝ ô Tree Controls Apply? Yes-No 2 Yes ô ô **Alteration** Controls Apply? 2 2 S ô S S Paint Controls External Railway Viaduct over Melton Reservoir CJ -No Yes Yes ô S The heritage place is a stone cairn and the land around the cairn for a distance of five metres, on the east bank of Arnolds Creek, opposite CJ Melrose Memorial Reserve. The heritage place is the site of the former underground tank, avenue of Sugar Gums 429-455 Bulmans Road-160 Station Road The heritage place is the station building, The heritage place is the house, laundry, 122-142 The Bullock Track, Melton West (Also in Brookfield and Exford)398-446 farmhouse, the peppercorn trees and potential archaeological remains in the John Campbell Miles farmhouse Former Robinsons House Tank Melton South Railway Station Brooklyn Road, Melton South Shamrock Place, Melton West and driveway and front fence. signal boxes and platforms. Melrose Memorial Cairn Clarkes Road, Brookfield **Kippenross**House Heritage Place PS Map Ref **Melton West** HO68H092 HO8H091 H093 H094 H095

Page 22 of 39

Item 12.15 Amendment C198 to the Melton Planning Scheme - City of Melton Heritage Assessments
Project 2018
Appendix 1 Amendment Documentation - undated

PS Map Ref	Heritage Place	External Paint Controls Apply?	Internal Alteration Controls Apply?	Tree Controls Apply?	Outbuildings or fences not exempt under Clause 43.01-4	Included on the Victorian Heritage Register under the Heritage Act	Prohibited uses permitted?	Name of Incorporated Plan under Clause 43.01-2	Aborigina heritage place?
	The heritage place is the underground tank and the land around the tank for a distance of five metres.								
960H <del>60H</del>	Bridge over Djerriwarth Greek-Melton State School No. 430 Unitt Street, Melton Bisused section of the Western HighwayThe heritage place is the bluestone school	-Yes	o <sub>N</sub>	-Yes	o <sub>Y</sub>	Yes Ref No H1658	NeYes	_	9
	house and rows of Peppercorn trees along school boundaries.								
НО97	Early crossing Place associated with the Djerriwarrh Bridge Disused section of the Western Highway-, Melton West and Brookfield The heritage place is the disused bridge, early crossing places, ford, quarry, tracks and potential archaeological sites near pridge.	O <sub>N</sub>	0 N	o Z	° Z	ON.	ON.		0 
H <del>0127</del> H098	House 'Nerowie' 461 Bulmans Road 155 Nerowie Road, Parwan The heritage place is the house-and the peppercorn tree at the rear of the property.	Yes	Yes - 'chapel'	O.	₩	¥es	ON.	o Z	se
Mt CottrellH099	Former Exford Shearing Shed 1182-1250 Exford Road, Eynesbury The heritage place includes three concrete silos.		1			Yes Ref No H2276	Yes		2
HO100	Former Dairy	Yes	No No	No	No No	No	Yes		9 8

Page 23 of 39

Item 12.15 Amendment C198 to the Melton Planning Scheme - City of Melton Heritage Assessments
Project 2018
Appendix 1 Amendment Documentation - undated

PS Map Ref	Heritage Place	External Paint Controls Apply?	Internal Alteration Controls Apply?	Tree Controls Apply?	Outsuidings or fences not exempt under Clause	Included on the Victorian Heritage Register under the Heritage Act	Prohibited uses permitted?	Name of Incorporated Plan under Clause 43.01-2	Aborigina heritage place?
	1180 Exford Road, Eynesbury The heritage place is the former dairy.								
H <del>0111</del> H0101	Mount Cottrell HomesteadHouse 167 Faulkners Road-865 Exford Road, Exford The heritage place is the house, stables and machinery shed.	<sup>o</sup> Z	8	<u>0</u>	<del>Yes-</del> No	2	Yes	,	<u>2</u>
HO102	Glengallon 77-207 Greigs Road West, Mount Cottrell The heritage place is the house.	ON.	% N	No	No	ON O	Yes	1	ON _
HO103	Former Dairy and Trees 30 and 35 Hickey Road, Exford The heritage place is the former dairy and the peppercorn trees.	<u>8</u>	ON	Yes	Yes	No	Yes	-	<u>8</u>
HO108HO104	Fermer Australian Beam Wireless Receiving StationMoloney's Farm Site & Water Reserve 653-701 Greigs Read and 703-735 Greigs Read 1884-1908 Mount Cottrell Road and and adjacent to Werribee River, Mount Cottrell The heritage place is the underground tank remains, dry stone walls and two peppercorn trees adjacent to the tank.	° ×	° ×	-Yes	-Yes	<del>Yes Ref No</del> H2278	YesNo		° <u>~</u>
HO105	MtMount Cottrell Road Stock Yard, Ruins and Dry Stone Walls 1476 – 1570 MtMount Cottrell Road, Mount Cottrell	o Z	<u>0</u>	Yes	Yes	O <sub>N</sub>	ON.		<u>2</u> _

Item 12.15 Amendment C198 to the Melton Planning Scheme - City of Melton Heritage Assessments Project 2018
Appendix 1 Amendment Documentation - undated

PS Map Ref	Heritage Place	External Paint Controls Apply?	Internal Alteration Controls Apply?	Tree Controls Apply?	Outsuidings or fences not exempt under Clause	Included on the Victorian Heritage Register under the Heritage Act	Prohibited uses permitted?	Name of Incorporated Plan under Clause 43.01-2	Aborigina heritage place?
	The heritage place is the complex of dry stone walls, dam and stockyards, house ruins, underground tank, mature Peppercom and Sugar Gums.								
HO107	House 285 Nerowie Road, Parwan The heritage place is the house.	ON.	ON.	ON	9 2	ON.	Yes	1	<u>0</u>
HO108	Former Australian Beam Wireless Receiving Station 653-701 Greigs Road and 703-735 Greigs Road, Fieldstone	ı				Yes Ref No H2278	Yes		o <sub>N</sub>
HO104HO109	Moloney's Farm SiteOld Rockbank Middle -Water ReserveRoad (Cobblestone Road) 1884-1908 Mt Cottrell Road and land edjacentto Werribee River'In Reserve, The Bridges, Caroline Springs The heritage place is the underground tank remains, dry stone walls and two peppercorn trees adjacent to the tanka cobblestone road and the land around the road for a distance of five metres.	<u>0</u>	O <sub>N</sub>	ves-No	<del>Yes-</del> No	O <sub>N</sub>	0 <sub>N</sub>		<u> </u>
HO110	Kerr Farm Site  1780-1882 Boundary Road, Mount Cottrell The heritage place is the remains of a stone house, cistern, internal and boundary dry stone walls, stockyards, a gatepost and a cobbled area near the house.	ON.	o Z	No	Yes	°N	No	Kerr Farm Site, Incorporated Plan	O <sub>N</sub>
Parwan									_
								Page 24 of 39	

Appendix 1 Amendment Documentation - undated

heritage place? -65-543 Greigs Incorporated Plan under Road East, Incorporated Plan Page 25 of 39 Name of Clause 43.01-2 Prohibited uses permitted? Yes Kes Kes Kes Yes ₽ Heritage Act 2017? Included on the Victorian under the Register ₽ ₽ S ₽ Outbuildings 43.01-4 exempt Clause Ne Yes under Ne Yes Xes Xes ₽ ₽ Tree Controls Apply? Xes Xes Yes ₽ ₽ ô Alteration Controls Apply? ₽ ₽ ₽ S Paint Controls Apply? External Yes-No ₽ ₽ ₽ ž driveway trees of eypress and eucalyptus in three rows along the edge of the two drivewaysgambrel roofed outbuilding in the yard and mature eucalypts and peppercorn trees flanking the long drive, and peppercorn trees with the house yard (rear 77-347 Holden Road 65-543 Greigs Road 155 Nerowie Road-167 Faulkners Road, Mount Cottrell The heritage place is the house, stables and machinery shed. The heritage place is the dry stone dam wall and dam. The heritage place is the house and Arrunga-House and Outbuilding House 'Nerowie' Mount Cottrell The heritage place is the house. Mt Kororoit Homestead 765-789 Holden Road Holden Road Dam 285 Nerowie Road 2-88 Leakes Rd East, Truganina Heritage Place Homestead of dwelling). HO54H0112 PS Map Ref HO98H0111 Plumpton H0497 H053 1062

Item 12.15 Amendment C198 to the Melton Planning Scheme - City of Melton Heritage Assessments Project 2018
Appendix 1 Amendment Documentation - undated

PS Map Ref	Heritage Place	External Paint Controls Apply?	Internal Alteration Controls Apply?	Tree Controls Apply?	Outsuidings or fences not exempt under Clause 43.01-4	Included on the Victorian Heritage Register under the Heritage Act 2017?	Prohibited uses permitted?	Name of Incorporated Plan under Clause 43.01-2	Aborigina neritage olace?
	The heritage place is the house, timber outbuildings, shearing shed, dry stone walls and peppercorn and palm trees.								
H <del>054</del> H0113	Bridge over Kororoit CreekPayne's Cottage Melton Highway-638-688 Greigs Rd East, Rockbank The heritage place is the early masonry bridgestone cottage.	Yes	<b>0</b>	8	° 2	2	NeYes		<u> </u>
НО58	House 911-935 Melton Highway The heritage place is the house and boundary plantings of Wonterey cypresses.	₩ <del>Q</del>	₩	<del>Yes</del>	₩e	N <sub>O</sub>	<del>Yes</del>	1	\$
H <del>055</del> H0114	Heuse-Rocklands' Homestead and Farm 974-1048 Melton Highway 619-653 Hopkins Road, Truganina The heritage place is the house-and dry stone wall and cypresses around house, dry stone walls, dam, stockyards, rear cottage farm setting, cypress tree on east side of house, Eucalypts along garden walls and saltbush to front of homestead.	Nain house	ON.	Yes	Yes	O <sub>N</sub>	Yes		<u> </u>
Н <del>056</del>	Gollars Court 1366-1496 Welton Highway The heritage place is the house:	Yes	₩	₩	₩e	<del>No</del>	Yes	1	<del>}</del>
H <del>057</del>	Norton-Ruin 1912-1962-Welton-Highway	<del>Yes</del>	₩	₩e	Yes	₩e	No	1	<del>Φ</del>
								Page 26 of 39	_

Page 27 of 39

Item 12.15 Amendment C198 to the Melton Planning Scheme - City of Melton Heritage Assessments Project 2018

Appendix 1 Amendment Documentation - undated

ŝ ž Incorporated Plan under Name of Clause 43.01-2 Prohibited uses permitted? kes Kes Yes Yes S Heritage Act 2017? Included on the Victorian Yes Ref No Yes Ref No under the H810 S S S Clause exempt 43.01-4 Yes-No under Yes å Tree Controls Apply? Yes ŝ ž Alteration Controls S ô S Paint Controls Apply? External ž ô S Bluestone CottageRockbank Community The heritage place is the dry stone dam wall and dam. The heritage place is the stone ruin and dry stone walls to the north and west. Peppercorn tree and gum tree adjacent to The heritage place is the house, underground tank, stables, and dry stone walls. The heritage place is the ruinous timber Beattys Road and 1992-2106 Western Highway buildingshall and immediate setting of 339 - 365 Tarletons Rd-, Bonnie Brook 1233 - 1287 Taylors Road, Deanside 2-88 Mt Cottrell Road Leakes Road Deanside Homestead Complex Ruinous Timber dwellingHall Rockbank Headstation Dam peppercorns and sugar gums. 96-103 Reed Court **Bonnie Doone** Heritage Place Rockbank Inn Rockbank HO64H0115 PS Map Ref H0118 H0117 H049 \$

Page 28 of 39

Item 12.15 Amendment C198 to the Melton Planning Scheme - City of Melton Heritage Assessments Project 2018

Appendix 1 Amendment Documentation - undated

heritage place? ŝ ŝ S ŝ Incorporated Plan under Name of Clause 43.01-2 Prohibited uses permitted? Kes <del>Kes</del> Yes Yes Yes Yes ₽ Heritage Act 2017? Included on the Victorian Register under the ₽ ₽ ₽ ô S ô S exempt Clause 43.01-4 under Kes Yes ₽ ₽ ŝ ŝ ŝ Tree Controls Apply? <del>kes</del> <del>/es</del> ₽ ŝ ŝ ŝ ž Alteration Controls Apply? ₽ ₽ ₽ S 2 ô S Paint Controls Apply? External Kes ₽ ô ₽ S 9 S The heritage place is the Edwardian house and the Victorian cottage. 1957-1963 Western Highway, Truganina 2057-2083 Western Highway, Rockbank 2341-2421 Western Highway, Rockbank The heritage place is the stone cottage. mmediate setting of peppercorns and The heritage place is the former hotel building. The heritage place is the hall and Former Rose and Crown Hotel The heritage place is the house. The heritage place is the house. 107-121 Water Reserve Road-, Rockbank Community Hall 638-688 Greigs Rd East 196 Sinclairs Road Payne's Cottage Heritage Place Leakes Road Grangefields sugar gums. House House House PS Map Ref HO119 HO128 H0122 HO113 HO115 HO120 H0121

MELTON PLANNING SCHEME

Item 12.15 Amendment C198 to the Melton Planning Scheme - City of Melton Heritage Assessments Project 2018
Appendix 1 Amendment Documentation - undated

PS Map Ref	Heritage Place	External Paint Controls Apply?	Internal Alteration Controls Apply?	Tree Controls Apply?	Outbuidings or fences not exempt under Clause 43.01-4	Included on the Victorian Heritage Register under the Heritage Act	Prohibited uses permitted?	Name of Incorporated Plan under Clause 43.01-2	Aborigina neritage olace?
	The heritage place is the homestead, palm and sugar gum trees surrounding the homestead, and the dry stone walls.								
Taylors-Hill									_
H0123	'Dalgook' Farm Complex Corner Calder Park Drive and Hume Drive, Taylors Hill The heritage place is the house, dry stone walls of the house paddock and dairy to the west, and shelter planting associated with the dry stone wall of the home paddock.	2	o Z	Yes	Yes	9 2	Yes		o Z
Toolern Vale									_
H <del>013</del>	1-ynulig' Homestead 477-569 Bensons Road The heritage place is the house, hipped outbuilding, draughthorse stabiling, underground tank, milking/shearing shed and Ganary Island Palms nearby the main house.	₩	<del>0</del> ₹	Yes	<del>Kes</del>	Ф 2	Yes		₽
H <del>038</del>	Stone Cottage 189-193 Blackhill Road The heritage place is the stone cottage.	Yes- random rubble walls	Ме	₩	₩e	Ne	Yes	1	₽
HO15H0124	House 'Angus Bowns'Grave, Ruin and Archaeological site Former 'Greenhills' Pastoral Station 546-570 Bleekhill Road-36-49 O'Connell Avenue, Toolern Vale	°Z	ON.	No No	°Z	No.	<del>Yes</del> No	ı	<u>~</u> _
								Page 29 of 39	

Page 30 of 39

Item 12.15 Amendment C198 to the Melton Planning Scheme - City of Melton Heritage Assessments Project 2018
Appendix 1 Amendment Documentation - undated

PS Map Ref	Heritage Place	External Paint Controls Apply?	Internal Alteration Controls Apply?	Tree Controls Apply?	Oufuidings or fences not exempt under Clause	Included on the Victorian Heritage Register under the Heritage Act	Prohibited uses permitted?	Name of Incorporated Plan under Clause 43.01-2	Aborigina heritage place?
	The heritage place is the housefenced grave, stone ruin and potential archaeological remains of the sheep yards/wash.								_
НОЗ7НО125	Pinewood' Hemestead Former Mowbray College Patterson Campus 783-829 Bleekhill Road-102-112 Centenary Avenue, Kurunjang The heritage place is the stone house, dry sione walls. The old pine garden and driveway plantings, the Aleppo pine at the front gate. The Hawthorn plantings, and the old pear and pine trees near the original homestead site.	Yes-the bluestone portions of the homestead-	\$	<del>Yes-</del>	<del>\$</del>	Yes Ref No H2319	Yes		9
H <del>039</del>	House & Bullock Track 847-1071 Blackhill Road The heritage place is the house and former Bullock track remains:	₩	₩	<del>N</del>	<del>Yes</del>	ΦX	<del>Yes</del>	1	<u>\$</u>
Н <del>040</del> Н0127	Plumpton Hare EnclosureHouse 847-1071 Blackhill Read-161 Bulmans Road, Melton West The heritage place is the remains of an enclosure made of dry stone walls and the land around the enclosure for a distance of five metres including the old eucalyptus in the enclosurehouse and the pepper	2	8	Yes	<u>0</u>	2	<b>N</b> e√es		<u> </u>
H <del>0</del> 17	*Melton Park* 691-801 Bulmans Road	No O	φχ	Yes	<del>/es</del>	₩	Yes	1	φ

MELTON PLANNING SCHEME

Item 12.15 Amendment C198 to the Melton Planning Scheme - City of Melton Heritage Assessments
Project 2018
Appendix 1 Amendment Documentation - undated

PS Map Ref	Heritage Place	External Paint Controls Apply?	Internal Alteration Controls Apply?	Tree Controls Apply?	Outbuildings or fences not exempt under Clause	Included on the Victorian Heritage Register under the Heritage Act	Prohibited uses permitted?	Name of Incorporated Plan under Clause 43.01-2	Aborigir neritage slace?
	The heritage place is the house, garden setting of cypress, peppercorn and other exotics and stables.								
H044	'Glencoe' 518-610 Blackhill Road The heritage place is the stone house, dry stone walls, stables, dairy, fowl house, pig pen and Norfolk Island pines at the entrance to the homestead.	Yes – homestead and stable/dairy	\$	<del>Yes</del>	<del>Ke</del>	<del>\</del>	Yes	1	<u>\$</u>
H <del>018</del>	Paine's Cottage 152-176 Chapmans Road The heritage place is the timber cottage; remant front fence and four Italian eypresses.	₩	₩	Yes	Yes	Υ Φ	Yes		\$
<del>1036</del>	'Greenhills' 1260-1398 Diggers Rest-Coimdai Road The heritage place is the house, outbuildings-garden setting of palm, eucalypt, and peppercorn trees in front of house, isolated oak tree near creek, and remnant conifers near house, dry stone walls and dams.	<b>♥</b>	<b>9</b> √	<del>768</del>	<del>Kes</del>	Ne	<del>/6</del> s		\$
Н <del>О</del> 20	Former Condons Bairy 1397 Diggers Rest Coimadai Road The heritage place is the former dairy and rubble walls.	Yes	₩ <del>0</del>	₩	Yes	Ν Φ	Yes	1	<u>₹</u>
HO21HO128	'Toolern Park' Stoneleigh	No	No	Yes	Yes	No	<del>Yes</del> No	-	N <sub>O</sub>

Page 31 of 39

Appendix 1 Amendment Documentation - undated

heritage place? ş Incorporated Plan under Page 32 of 39 Name of Clause 43.01-2 Prohibited uses permitted? YesNo Kes Kes S Heritage Act 2017? Included on the Victorian under the ₽ S S Clause exempt 43.01-4 Yes-No under ô Tree Controls Apply? Yes ₽ ô Alteration Controls Apply? ₽ ₽ ô S Paint Controls External ₽ ₽ ô The heritage place is the heuse, homestead, palm and sugar gum trees surrounding the homestead, and the dry stone walls-and 398-428 Exford Road, Weir Views The heritage place is the memorial and the land around the memorial for a distance of five metres Federation weatherboard house In Reserve off Diggers Rest Coimadai Road 310 - 360 Gisborne Melton Road430-458 Exford Road, Weir Views The heritage place is the house, and two City of Melton Heritage Assessments Project 2018: Statements of Significance 1558-1672 Diggers Rest-Coimdai Road HouseStaughton -OutbuildingInfant The heritage place is the house and and its setting towards Exford Road. Statement of significance: 2203 Diggers Rest Coimdai Road 196 Sinclairs Road, Deanside War-MemorialHouse 78-132 Hoggs Road House 'Kuloomba' mature conifers Heritage Place 'Norwood' Grave PS Map Ref HO23H0129 HO27H0130 H022

MELTON PLANNING SCHEME

Page 33 of 39

Item 12.15 Amendment C198 to the Melton Planning Scheme - City of Melton Heritage Assessments Project 2018
Appendix 1 Amendment Documentation - undated

Aborigina heritage place?		<del>V</del>	\$	9	₽
Name of Incorporated Plan under Clause 43.01-2		1	1	1	1
Prohibited uses permitted?		Yes	₩	भ <del>ि</del>	Ne
Included on the Victorian Heritage Register under the Heritage Act		N⊖	Ψ	₩	₩
Outbuidings or fences not exempt under Clause 43.01-4		N <del>o</del>	₩	Yes	₩
Tree Controls Apply?		No	Yes	Yes	Yes
Internal Alteration Controls Apply?		₩	₩	<del>\$</del>	₽
External Paint Controls Apply?		Yes	<del>Yes</del>	Yes—brick stables; stone cottages and shed	Kes
Heritage Place	The heritage place is the house and rendered brick outbuilding and the immediate setting of cypress treesgrave and its associated setting including a copse of trees and the view to the valley of Toolern Creek to the east.  Statement of significance:  City of Melton Heritage Assessments Project 2018: Statements of Significance	Former 'Yangardook' Cottage 575-685 Gisborne Melton Road The heritage place is the stone cottage.	Ruin - Welntesh Cottage - 687-777 Gisborne - Melton Road The heritage place is the stone ruin and peppercon free.	'Glen Elgin'. 766-858 Gisborne Melton Road The heritage place is the house, stables, imber shed, underground tank, shearing shed, two stone coltages, callid yards and the immediate setting of Monterey cypresses along the drive, conflers and palm in main house garden, the Algerian Oaks, Bunya Bunya Pine, Osage Orange and English Elms.	Ruin 'The Elms' 779-859 Gisborne Melton Road The heritage place is the stone ruin:
PS Map Ref		Н <del>029</del>	НӨ28	H <del>03</del> 4	НОЗӨ

MELTON PLANNING SCHEME

Item 12.15 Amendment C198 to the Melton Planning Scheme - City of Melton Heritage Assessments
Project 2018
Appendix 1 Amendment Documentation - undated

PS Map Ref	Heritage Place	External Paint Controls Apply?	Internal Alteration Controls Apply?	Tree Controls Apply?	Outbuidings or fences not exempt under Clause	Included on the Victorian Heritage Register under the Heritage Act 2017?	Prohibited uses permitted?	Name of Incorporated Plan under Clause 43.01-2	Aborigina heritage place?
H <del>024</del>	Farm Complex 1229-1279 Gisborne Melton Road The heritage place is the house, cottage, stone ruin, underground tank, brick garage and-potential archaeological remains:	Yes - brick garage (former dairy) and stone ruins	<del>\</del>	₩	Yes	₩	Yes		<del>§</del>
H025	House 1374 - 1404 Gisborne Melton Road The heritage place is the house.	₩	N <del>O</del>	₩e	<del>N</del>	₩e	Yes	1	θ
НО26	House - Creighton: 1618 Gisborne Melton Road The heritage place is the house and immediate garden setting and the two Ganary Island Palm trees at the front of the house.	<del>Yes</del>	₩	Yes	₩	No.	Yes	1	Φ <u></u>
H <del>032</del>	Hjorth's Farm 163 Hjorths Read The heritage place is the dry stone wall dam, terraces, remains of the trigation system and orchard trees.	\$	Ψ	<del>Yes</del>	94	₩	Ne		Φ.
Н <del>035</del>	Wettle Grove' House & Shed 117-125 McPhersons Road The heritage place is the house, shearing shed and stable.	θV	ΝΦ	No	Yes	₩	Yes	1	₽
HO124H0131	Behlen Shed	No	No	No	No No	No	No		<u>N</u>

Page 34 of 39

Page 35 of 39

Item 12.15 Amendment C198 to the Melton Planning Scheme - City of Melton Heritage Assessments Project 2018

Appendix 1 Amendment Documentation - undated

heritage place? 9 9 Incorporated Plan under Name of Clause 43.01-2 Prohibited uses permitted? ô ô Included on the Victorian Heritage Act under the 2017? ž ž Outbuildings or fences Clause exempt 43.01-4 under Yes Yes Tree Controls approximately 13 Sugar Gums located in overlay Apply? Yes, Yes Alteration Controls nternal Apply? S S Paint Controls External Apply? õ The heritage place is the weatherboard house at 2-6 Sherwin Court, Melton and the three outbuildings (stables, large gabled shed and small office building) as well as The heritage place is the Federation period remains of the sheep yards/washmid-20th century prefabricated frameless steel shed adjacent to both the house and the grave attached exercise yard with Sugar Gums. City of Melton Heritage Assessments Project 2018: Statements of Significance Project 2018: Statements of Significance the Sugar Gums (Eucalyptus cladocalyx) Melton Stud, including the weatherboard residence, the grave of 'The Welkin' and 36-49 O'Connell Avenue (On the railway 2-6 Sherwin Court, 2 Killarney Drive, 2a Sherwin Court, Melton reserve, part of 2-98 Staughton Street) House and Outbuildings (Tara Stud) The heritage place is the <del>fenced grave</del> stone ruin and potential archaeologica Station Brooklyn Road, Melton South City of Melton Heritage Assessments and a weatherboard stallion box and Grave, Ruin-&-Archaeological site 325 Clarkes Road, Brookfield Statement of significance: Statement of significance: Former Melton Stud Heritage Place PS Map Ref HO133 H0132

MELTON PLANNING SCHEME

MELTON PLANNING SCHEME

Item 12.15 Amendment C198 to the Melton Planning Scheme - City of Melton Heritage Assessments Project 2018
Appendix 1 Amendment Documentation - undated

Jon Wood	ı				1	10 Police   10 Pol	o di	, o e e	, in the second
PS Map Ket	Heritage Place	External Paint Controls Apply?	Internal Alteration Controls Apply?	Iree Controls Apply?	Outsuidings or fences not exempt under Clause 43.01-4	Included on the Victorian Heritage Register under the Heritage Act	Prohibited uses	Name of Incorporated Plan under Clause 43.01-2	Aborigina heritage place?
	the metal horse walker at 2 Killarney Drive and the row of 11 cyprus trees on the adjacent public reserve at 2A Sherwin Court, Melton.  Statement of Significance: City of Melton Heritage Assessments Project 2018: Statements of Significance								
H046H0134	HouseWater Reserve, Beattys Road, 2-200 Porteous Road660A Beattys Road, Bonnie Brook  The heritage place is the housewater reserve (land) adjoining the east side of Kororoit Creek, north of Beattys Road and including the dry stone wall on the north-eastern boundary.  Statement of significance:  City of Melton Heritage Assessments Project 2018: Statements of Significance	°N	02	ON	MeYes, dry stone wall located on the reserve	O <sub>N</sub>	YesNo		<u>°                                     </u>
Truganina									_
H <del>0412</del> H0135	HouseFormer OutbuildingFulham Park 65-543 Creigs Read East1267-1289 Beattys Road, Grangefields The heritage place is the house and gambrel reofed outbuilding in the yard and mature eucalypts and peppercent trees flanking the long drive, and peppercent trees flanking the long drive, and peppercent frees with the house yard (rear of dwellingremnants of the Victorian stone cottage at the former Fulham Park and the nearby riveted vessels (movable elements).  Statement of significance:	Yes	°Z	ON.	<del>Yes-</del> No	<del>Yes-</del> No	9/	<del>Yes</del>	p <del>5-543</del> Sreigs-Rot E-ast; neorporate Pan-
								Page 36 of 39	

Page 37 of 39

Item 12.15 Amendment C198 to the Melton Planning Scheme - City of Melton Heritage Assessments
Project 2018
Appendix 1 Amendment Documentation - undated

PS Map Ref	Heritage Place	External Paint Controls Apply?	Internal Alteration Controls Apply?	Tree Controls Apply?	Outsuidings or fences not exempt under Clause	Included on the Victorian Heritage Register under the Heritage Act	Prohibited uses permitted?	Name of Incorporated Plan under Clause 43.01-2	Aborigina heritage place?
	City of Melton Heritage Assessments Project 2018: Statements of Significance								
HO136	Beattys Bridge Beattys Road, crossing of Kororoit Creek, Aintree	ON N	ON ON	°N	o N	°N	No	1	o <sub>N</sub>
	The heritage place is the remains of the timber bridge known as Beattys Bridge which crosses Kororoit Creek and the cobbled roadway to the west.								
	Statement of significance: City of Melton Heritage Assessments Project 2018: Statements of Significance								
HO114H0137	*Rocklands* Homestead Farm Tibbermore	Yes - main houseNo	No No	Yes	Yes	o <sub>N</sub>	<del>Yes</del> No	,	<u>۸</u>
	The heritage place is the house-dry-stene wells, dam, stockyards, rear cottage farm setting, cypress tree on east side of house, Eucalypts along garden walls and saltbush to front of homestead known as Tibbermore, outbuildings and tank.  Statement of significance:								
	City of Melton Heritage Assessments Project 2018: Statements of Significance								
Dry Stone Walls									_
HO200	Mount Cottrell Dry Stone Wall Precinct	No	No	No	Yes	No	No	,	No
HO201	Mount Kororoit Dry Stone Wall Precinct	No	No	No	Yes	No	No		No
HO202	She-Oak Hill Dry Stone Wall Precinct	No	No	No	Yes	No	No	,	No

MELTON PLANNING SCHEME

ORDINARY MEETING OF COUNCIL

Item 12.15 Amendment C198 to the Melton Planning Scheme - City of Melton Heritage Assessments
Project 2018

Appendix 1 Amendment Documentation - undated

PS Map Ref Heritage Place	Heritage Place	External Paint Controls Apply?	Internal Alteration Controls Apply?	Tree Controls Apply?	Outsuidings or fences not exempt under Clause 43.01-4	Included on the Victorian Heritage Register under the Heritage Act	Prohibited us permitted?	ses Name of Incorporated Plan under Clause 43.01-2	Aborigina heritage place?
HO203	Mount Atkinson Dry Stone Wall Precinct No	No	No	No	Yes	No	No		No
HO204	Greigs Road Dry Stone Wall Precinct	No	No	No	Yes	No	No	,	No
HO205	Selection Wall	No	No	No	Yes	No	No		No
HO206	Plumpton Road Wall	No No	No	No	Yes	No	No		No

Page 38 of 39

Appendix 1 Amendment Documentation - undated

#### MELTON PLANNING SCHEME

24/04/2019

## SCHEDULE TO CLAUSE 72.04 DOCUMENTS INCORPORATED IN THIS PLANNING SCHEME

## 1.0 Incorporated documents

<del>06/02/2020</del>--/--/----<del>G217melt</del>Proposed C198me

Name of document	Introduced by:
Australian Standard AS2021-2015, Acoustics – Aircraft Noise Intrusion – Building Siting and Construction, Standards Australia Limited, 2015	VC107
Ballarat Line Upgrade Incorporated Document, August 2018	GC95
Ballarat Line Upgrade - Toolern Station Incorporated Document, January 2018	C194
Calder Park Train Stabling and Maintenance Yards Incorporated Document, September 2012	C125
Caroline Springs Town Centre Comprehensive Development Plan August 2000	C14
Chartwell Restructure Allotment Plan (August 1992)	NPS1
City of Melton Heritage Assessments Project 2018: Statements of Significance	C198
Conditions for use of Lots 1&2 LP30733K, Plumpton Road for rock crushing	C9
Conditions for use of south-west corner of Greigs Road and Mount Cottrell Road, Melton, Crown Portions 1 and 2, Section 11, Parish of Pywheitjorrk for Extractive Industry	C13
Design and Siting Guidelines for Rural Zones, Melton Shire Council, 1996	NPS1
Diggers Rest Development Contributions Plan, March 2012 (Amended September 2017)	C181
Diggers Rest Native Vegetation Precinct Plan, March 2012	C121
Diggers Rest Precinct Structure Plan, March 2012 (Amended September 2017)	C181
Eynesbury Station Incorporated Plan, September 2001	C20
Eynesbury Township Stages 5, 6 and 13 Native Vegetation Removal and Offset Requirements, May 2017	C176
Fibre Optic Project, Integrated Approval Requirements, December 2002	VC17
Guidelines for the Preparation of Environmental Management Plans in Melton's Rural Areas, Melton Shire Council, 1996	NPS1
HO110 Kerr Farm Site 1780-1882 Boundary Road, Mt Cottrell Incorporated Plan (2009)	C71
HO112 65-543 Greigs Road, Truganina Incorporated Plan (2009)	C71
HO128 Stoneleigh Homestead Complex, 196 Sinclairs Road, Rockbank – Statement of Significance, June 2016	C147
House at 344-384 Exford Road, Weir Views (SPI: 3\PS422772): Statement of Significance, April 2019.	<del>C199melt</del>
Kororoit Precinct Structure Plan, December 2017 (Amended April 2019)	C203melt
Melbourne Metro Rail Project: Upgrades to the Rail Network Incorporated Document, May 2018	GC96
Welton Cemetery Incorporated Plan (2008)	C73
Welton Dry Stone Wall Study Volume 3 – Statements of Significance, February 2016	C100
Melton North Precinct Structure Plan Development Contributions Plan, May 2010 Amended June 2017)	GC75

Page 1 of 3

Item 12.15 Amendment C198 to the Melton Planning Scheme - City of Melton Heritage Assessments Project 2018
Appendix 1 Amendment Documentation - undated

## MELTON PLANNING SCHEME

Name of document	Introduced by:
Melton North Precinct Structure Plan, May 2010	C83
Melton Tourist Precinct Local Area Development Plan – February 1998	C4
Mount Cottrell Class A Recycled Water Storage Facility, Incorporated Document, March 2015	C138
Mt Atkinson & Tarneit Plains Infrastructure Contributions Plan, January 2020	C201melt
Mt Atkinson & Tarneit Plains Precinct Structure Plan, June 2017 (Amended January 2020)	C217melt
Outer Suburban Arterial Roads - Western Package Incorporated Document, June 2017	GC74
Palmers Road and Robinsons Road Upgrade (Sayers Road to Western Freeway, Truganina) Incorporated Document, July 2012	C81
Palmers Road Upgrade Project (Western Freeway to Calder Freeway) Incorporated Document, June 2017	C187
Paynes Road Precinct Structure Plan, February 2016	C161
Plumpton & Kororoit Infrastructure Contributions Plan, July 2018 (Amended October 2019)	C195melt
Plumpton Precinct Structure Plan, December 2017 (Amended April 2019)	C203melt
Rail Gauge Standardisation Project, Integrated Approval Requirements, December 2002	VC17
Ravenhall Concrete Segment Manufacturing Facility Incorporated Document, June 2018	C196
Regional Fast Rail Project, Integrated Approval Requirements, December 2002	VC17
Rail Infrastructure Projects Ballarat Rail Corridor Deviation: Fibre Optic Project, Integrated Approval Requirements (August 2003)	C40
Rail Infrastructure Projects Ballarat Rail Corridor Deviation: Regional Fast Rail Project, Integrated Approval Requirements (August 2003)	C40
RDAV Rockbank Facility Incorporated Document, July 2013	C151
Regional Rail Link Project Section 1 Incorporated Document, March 2015	GC26
Regional Rail Link Project Section 2 Incorporated Document, March 2015	GC26
Robinsons Road Employment Area South Native Vegetation Precinct Plan, February 2011	C65
Rockbank Development Contributions Plan, August 2016	C145
Rockbank Precinct Structure Plan, August 2016	C145
Rockbank North Development Contributions Plan, March 2012	C120
Rockbank North Native Vegetation Precinct Plan, March 2012	C120
Rockbank North Precinct Structure Plan, March 2012	C120
Shire of Melton Heritage Study Stage 2: Volume 6- Statements of Significance, March 2009	C71
Small Lot Housing Code, August 2014	GC22
Statement of Significance – 161 Bulmans Road, Melton West, May 2011	C113
Statement of Underlying Provisions - Land reserved for the Outer Metropolitan Ring and the E6 Transport Corridor, July 2010 (updated May 2012)	C128
Staughton Infant Grave: Statement of Significance, April 2018	<del>G199melt</del>

Page 2 of 3

Item 12.15 Amendment C198 to the Melton Planning Scheme - City of Melton Heritage Assessments Project 2018
Appendix 1 Amendment Documentation - undated

## MELTON PLANNING SCHEME

Name of document	Introduced by:
Sunbury Electrification Project Incorporated Document February 2010	C96
Taylors Hill West Precinct Structure Plan (including the Taylors Hill West Native Vegetation Precinct Plan) May 2010 (Amended December 2016)	C178
Taylors Hill West Development Contributions Plan, July 2010 (Amended June 2017)	GC75
Toolern Park Precinct Structure Plan, August 2014	C122
Toolern Park Development Contributions Plan, August 2014 (Amended June 2017)	GC75
Toolern Precinct Structure Plan (including Toolern Native Vegetation Precinct Plan), July 2011 (Amended February 2019)	C172melt
Toolern Development Contributions Plan, July 2011 (Amended February 2019)	C172melt
Water for a Growing West Project Incorporated Document, July 2014	GC18
Western Highway Realignment (Melton to Bacchus Marsh) Incorporated Document, December 2009	C94

Page 3 of 3

## ORDINARY MEETING OF COUNCIL

## **14 SEPTEMBER 2020**

Item 12.15 Amendment C198 to the Melton Planning Scheme - City of Melton Heritage Assessments Project 2018

Appendix 1 Amendment Documentation - undated

MELTON PLANNING SCHEME

# City of Melton Heritage Assessments Project 2018: Statements of Significance

## **Contents**

HO129 – House at 398-428 Exford Road, Weir Views Statement of Significance	e 2
HO130 – Staughton Infant Grave Statement of Significance	2
HO131 – Behlen Shed Statement of Significance	5
HO132 – Former Melton Stud Statement of Significance	6
HO133 – House and Outbuildings (Tara Stud) Statement of Significance	8
HO134 – Water Reserve, Beattys Road Statement of Significance	10
HO135 – Former Fulham Park Statement of Significance	11
HO136 – Beattys Bridge Statement of Significance	12
HO137 – Tibbermore Statement of Significance	13

1

Appendix 1 Amendment Documentation - undated

MELTON PLANNING SCHEME

## House at 398-428 Exford Road, Weir Views Statement of Significance

Heritage House PS ref HO129 no:



## What is significant?

The Federation weatherboard house at 398-428 Exford Road, Weir Views.

The weatherboard house originally had a symmetrical façade. It was later extended at the northern end in a similar manner to the original section so that the entry is located off-centre (towards the southern end). Two red brick chimneys survive to the southern elevation and the roof is clad in corrugated sheet metal. The original double hung sash windows have vertical glazing bars (that is the sashes are two-paned).

## How is it significant?

The 'House' is of local historical and representative significance to the City of Melton.

## Why is it significant?

The house at 398-428 Exford Road, Weir Views is historically significant for being an early weatherboard house, likely to have been constructed during the first decade of the 20<sup>th</sup> century. It is one of a few such buildings in the City which are a testament to its rural history.

The Federation period house has associations with the Exford Estate, of which it formed part until the turn of the 21st century. It was probably built for a farm manager or the like. The house faces the northern group of outbuildings to Exford Homestead (located on the opposite side of the road), including the woolshed, coach house and former blacksmith's forge and residence. Though the residence is now separated from these buildings by Exford Road, the house maintains a visual relationship with the outbuildings and was likely erected before the road was created in 1911. The Exford Estate is significant for its associations with the earliest phase of European occupation of the Port Phillip District (later Victoria). Initially occupied by Dr John Watton, a member of the Port Phillip Association, it was taken over by Simon Staughton in 1842 and was retained by the Staughton family (Harry Werribee and Harold Werribee) until the late 1920s. (Criterion A)

The house is of representative significance for being a relatively intact example of turn of the century house. It has a distinct lack of detailing, not uncommon for timber houses in a rural location. In its appearance, it is similar to the other houses built about the turn of the 20<sup>th</sup> century associated with the Closer Settlement Scheme that was undertaken on Exford holdings. (Criterion D)

## **ORDINARY MEETING OF COUNCIL**

**14 SEPTEMBER 2020** 

Item 12.15 Amendment C198 to the Melton Planning Scheme - City of Melton Heritage Assessments Project 2018

Appendix 1 Amendment Documentation - undated

## Primary source

City of Melton Heritage Assessments Project 2018: Findings, RBA Architects and Conservation Consultants (November 2018)

Appendix 1 Amendment Documentation - undated

MELTON PLANNING SCHEME

## Staughton Infant Grave Statement of Significance

Heritage	Staughton Infant Grave	PS ref	HO130
Place:	430-458 Exford Road, Weir Views	no:	



#### What is significant?

The grave at 430-458 Exford Road, Weir Views, and its associated setting including the nearby copse of trees and the view to the valley of Toolern Creek to the east. The gravestone is comprised of a rectangular basalt base with a bevelled upper surface, surmounted by a remnant piece of white marble (likely to have originally been a cross) bearing a carved inscription – 'Died 11<sup>th</sup> October 1880 aged 9 months and 20 days'. The grave is almost certainly that of infant Rupert Werribee Staughton, the fourth child of Harry Werribee and Anna Maria Staughton who owned the Exford Estate.

#### How is it significant?

The grave is of local historical, rarity and representative significance to the City of Melton.

## Why is it significant?

The grave is historically significant as one of a few, but nonetheless rare, isolated marked graves in the Municipality with its original gravestone and in its original location. It is also the only known infant grave. It has strong associations with the prominent Staughton family, and the grave site is located on land that until recently was associated with the Exford Estate. (Criteria A & B)

The small basalt and marble gravestone is of representative significance for being a partly intact and original example. The base, a small basalt plinth, remains intact however the marble component, likely to have been a cross, has been broken. (Criterion D)

## Primary source

City of Melton Heritage Assessments Project 2018: Findings, RBA Architects and Conservation Consultants (November 2018)

Appendix 1 Amendment Documentation - undated

MELTON PLANNING SCHEME

## **Behlen Shed Statement of Significance**

Heritage Behlen Shed PS ref HO131
Place: Brooklyn Road, Melton South no:

(on the railway reserve, part of 2-98 Staughton Street)

THE STATE OF THE S

#### What is significant?

The mid-20th century prefabricated frameless steel shed.

The Behlen Shed is a prefabricated frameless steel structure, originally used as a grain shed/silo, with a distinct profile that allows a clear open span internally. The location of the original distribution auger/elevator is evident to the north (road) side as is another chute on the south (track) side. The format of the shed is windowless with three doorways on the track side. After it ceased being employed for grain or chaff, a large doorway was introduced to both short elevations.

### How is it significant?

The Behlen Shed is of local historical and aesthetic significance to the City of Melton.

#### Why is it significant?

Historically the Behlen Shed is significant as reflecting the extent of facilities required to support the chaff and grain industry in the municipality but particularly in the Melton South area, where the quality of the local grain and chaff was long recognised. It was erected during the mid-1960s for the Grain Elevator Board and was probably built as a storage shed initially with the elevator (distribution auger) and chute added by 1970. Due to the loss of the two nearby chaff mills to fire (in 1977 and 1987), the Behlen Shed is a potent reminder of the chaff mill and associated industry in the municipality generally but especially in the Melton South area where it was a major industry. (Criterion A)

The Behlen Shed is aesthetically significant as an imported prefabricated structure utilising the frameless Dubl-Panl system developed by the Behlen Manufacturing Company of Nebraska, USA. It was one of probably only 13 employed by the Grain Elevators Board of Victoria. The structure is frameless, has a distinct undulating profile, consisting of a variety of secondary corrugations, etc. imprinted in the sheets, which provides its inherent strength. (Criterion E).

## Primary source

City of Melton Heritage Assessments Project 2018: Findings, RBA Architects and Conservation Consultants (November 2018)

This document is an incorporated document in the Melton Planning Scheme pursuant to section 6(2)(j) of the Planning and Environment Act 1987

5

Appendix 1 Amendment Documentation - undated

MELTON PLANNING SCHEME

## Former Melton Stud Statement of Significance

HeritageFormer Melton StudPS refHO132Place:325 Clarkes Road, Brookfieldno:



## What is significant?

The Federation period Melton Stud, including; the symmetrical weatherboard residence with hipped roof, brick chimney and verandah to the front and two adjacent Sugar Gums (Eucalyptus cladocalyx), the grave of 'The Welkin' and one Sugar Gum and the weatherboard stallion box with hipped roof and attached exercise yard with approximately ten Sugar Gums that mark the outline of the original yard.

### How is it significant?

The former Melton Stud is of local historical and representative significance to the City of Melton.

#### Why is it significant?

Historically, Melton Stud is significant as an early thoroughbred stud in the Melton area, an activity for which the Municipality became noted. The stud was established in 1906 by highly regarded racehorse breeder E E D Clarke, brother of Sir Rupert Clarke. During his lifetime, Clarke was reported to be the 'biggest stake-winner of all time on the Australian Turf'. In the 29 years that Clarke owned Melton Stud, he purchased, bred and sold many renowned racehorses. The most famous of the horses he owned was the imported English horse 'The Welkin' whose grave is located at the site. At the time of his death, 'The Welkin' was noted as one of the most successful sires in Australia. Another of Clarke's noted horses was the Melton Stud bred 'Trivalve' who in a single year won the AJC Derby (Sydney), the Victoria Derby and the Melbourne Cup.

It is also significant for its associations with the subdivision of the substantial Exford Estate which occurred from the beginning of the 20th century and marked a major new era in the history of the Melton area. (Criterion A)

The former Melton Stud is of representative significance as an example of an early Federation period horse stud complex. It includes the original residence, outbuildings and planted Sugar Gums. The weatherboard house has characteristics typical of the Federation period including the hipped roof with continuous verandah and lapped corrugated metal sheeting, as well as the face brick chimney with terracotta pots and the symmetrical composition with central entry and timber sash windows.

## ORDINARY MEETING OF COUNCIL

**14 SEPTEMBER 2020** 

Item 12.15 Amendment C198 to the Melton Planning Scheme - City of Melton Heritage Assessments Project 2018

Appendix 1 Amendment Documentation - undated

The nearby timber stallion box is largely intact and retains original lapped corrugated metal sheeting to the hipped roof with galvanised ogee profile gutters, both typical of the period. The structure has a timber stable door to the front and a band of louvres to the upper part of the walls.

The thirteen mature Sugar Gums, which were planted when the stud was established, contribute to the setting of the house and the grave which is located close to the property entry. Many of the Sugar Gums in the vicinity of the stallion box mark the boundary of the attached exercise yard. The location of the house at the southern end of the property, high on the riverbank overlooking the reservoir but oriented towards the outbuildings and paddocks, contributes to an understanding of the former stud, reflecting both the premier location of the land and the important standing of the horses. (Criterion D).

#### **Primary source**

City of Melton Heritage Assessments Project 2018: Findings, RBA Architects and Conservation Consultants (November 2018)

Appendix 1 Amendment Documentation - undated

MELTON PLANNING SCHEME

## House and Outbuildings (Tara Stud) Statement of Significance

Heritage House and Outbuildings (Tara Stud)
Place: Place: Ps ref HO133
2-6 Sherwin Court, 2 Killarney Drive, 2a Sherwin Court, Melton



### What is significant?

The weatherboard house at 2-6 Sherwin Court, Melton and the three largely intact outbuildings (stables, large gabled shed and small office building) as well as the metal horse walker at 2 Killarney Drive and the row of 11 cypress trees on the adjacent public reserve (2A Sherwin Court).

The Old English Revival style house has a gable roof clad in terracotta tiles a squat clinker brick chimney and multi-paned timber windows. In addition to the house, both the stables and the office building have similar decorative treatments to the gable end including timber bargeboards terminating with a curved section and overlapping boards with rounded ends (excluding the office building).

## How is it significant?

The house at 2-6 Sherwin Court, Melton is of local historical and aesthetic significance to the City of Melton. The three largely intact outbuildings, the horse walker (2 Killarney Drive) and the associated row of cypress trees (2A Sherwin Court) are of historic significance and representative significance.

### Why is it significant?

Historically Tara Stud is representative of the facilities employed during the mid-20th century for the horse industry, which was an important industry for the Municipality from the late nineteenth century. The site has a long association with equine activity as it was part of the 'sports paddock' which was used for various events including hunt club gatherings during the 19th century. From 1959, Tara Stud was owned by Russell George O'Shea who was secretary of the Metropolitan and Country Trotting Association and owned successful trotters including 'Tara Dream'.

Historically the site is also associated with notable local identities including the Hornbuckle family and later was occupied by the Nixons who were related to the Hornbuckles. (Criterion A)

The single storey house at 2-6 Sherwin Court, Melton is of aesthetic significance for being a largely intact, weatherboard example of the Old English Revival style. The design is distinguished by the feature brickwork detailing to the entry porch and vertical battened boards to the gable ends. Possibly no other example of this style exist in the Municipality. (Criterion E)

## ORDINARY MEETING OF COUNCIL

**14 SEPTEMBER 2020** 

Item 12.15 Amendment C198 to the Melton Planning Scheme - City of Melton Heritage Assessments Project 2018

Appendix 1 Amendment Documentation - undated

The Tara Stud outbuildings (at 2 Killarney Drive) are of representative significance as largely intact examples of horse facilities constructed during the mid-20th century. The small office building and the large shed incorporate decorative timber detailing to the gable ends which relate to that of the house and reflect the high quality of the facilities. The horse walker contributes to understanding the former use of the site whilst the row of mature cypresses (2A Sherwin Court) contribute to the setting of the former stud. (Criterion D)

## Primary source

City of Melton Heritage Assessments Project 2018: Findings, RBA Architects and Conservation Consultants (November 2018)

Appendix 1 Amendment Documentation - undated

MELTON PLANNING SCHEME

## Water Reserve, Beattys Road Statement of Significance

Heritage	Water Reserve, Beattys Road	PS ref	HO134
Place:	660A Beattys Road, Bonnie Brook	no:	



#### What is significant?

The water reserve (land) adjoining the east side of Kororoit Creek, north of Beattys Road and including the dry stone wall on the north-eastern side. The reserve (landscape) is located at the important Beattys Road crossing of Kororoit Creek.

The relatively flat parcel of land is located close to the ruins of the former Rockbank Inn and has a rural context. Temporarily reserved in 1876, the site remains undeveloped and includes a small number of trees. It has an approximate area of 7 hectares.

## How is it significant?

The Beattys Road water reserve is of local historical significance to the City of Melton.

#### Why is it significant?

Historically the Beattys Road water reserve is significant as a place that was set aside when the Village Reserve adjoining Kororoit Creek was subdivided into smaller lots during the 1870s. It is historically associated with both Beattys Road, which was once part of an early route used by diggers travelling between Melbourne and Ballarat, and the nearby Rockbank Inn, which accommodated some of these travellers.

More broadly, land for water reserves was set aside across the dry plains of the Melton area to support both smaller local farmers and travellers with stock by providing access to watercourses which had otherwise been largely restricted though private ownership. The reserve on Beattys Road is one of only a few identified rural water reserves that remain in the City of Melton. These water reserves were an important local resource in the 19th and early 20th centuries. The drystone wall located on the north-east side of the reserve also reflects the early practices of private landowners on Melbourne's western plains. (Criterion A)

## Primary source

City of Melton Heritage Assessments Project 2018: Findings, RBA Architects and Conservation Consultants (November 2018)

Appendix 1 Amendment Documentation - undated

MELTON PLANNING SCHEME

## Former Fulham Park Statement of Significance

Heritage	Former Fulham Park	PS ref	HO135
Place:	1267-1289 Beattys Road, Grangefields	no:	



#### What is significant?

The remnants of the Victorian stone cottage at the former Fulham Park and the nearby riveted vessels (movable elements). The modest, circa 1860s cottage has a symmetrical format and retains an early chimney to each side.

## How is it significant?

The remnants of the cottage and the nearby vessels are of local historical and representative significance to the City of Melton.

## Why is it significant?

Historically, the remains of the cottage are significant as a relic of early settlement in the Melton area and was likely constructed during the selection era of the 1860s when a number of small farmers settled in the Rockbank district. The site is also significant for its association with the operations of the Cockbill family who established a successful pig and poultry stud at Rockbank during the early 20th century and also operated a knackery. The riveted vessels located to the south-east of the cottage are likely some of the only fabric that remains from the industrial activities of the Cockbill Brothers who operated in the area for almost 50 years.

Having been partly damaged by the devastating 1965 Toolern Vale fire, the ruin is also a testament to the destructive fires which destroyed many buildings in the municipality. (Criterion A)

The circa late-1860s cottage is a representative example of a Selection era dwelling, of which few survive in the Melton area. Although now ruinous, the remains of the basalt building are typical of small farm cottages constructed in the western volcanic plains in that era. Typical characteristics include the modest size, symmetrical composition with central doorway and the use of undressed basalt. (Criterion D)

## Primary source

City of Melton Heritage Assessments Project 2018: Findings, RBA Architects and Conservation Consultants (November 2018)

Appendix 1 Amendment Documentation - undated

MELTON PLANNING SCHEME

## **Beattys Bridge Statement of Significance**

Heritage	Beattys Bridge	PS ref	HO136
Place:	Beattys Road, crossing of Kororoit Creek, Aintree	no:	



#### What is significant?

The remains of the timber bridge known as Beattys Bridge which crosses Kororoit Creek and the stone cobbles located to the west of the bridge. The 3-span bridge has unhewn piles, stringers and corbels with large sawn cross beams and remnants of a circa 1930s longitudinal deck.

#### How is it significant?

The remains of Beattys Bridge and the nearby stone cobbles are of local historical significance to the City of Melton.

## Why is it significant?

Historically, the Beattys Bridge ruins are significant as the remains of a timber vehicular bridge from the late 19th/early 20th century, of which only a few remain in the City of Melton. Beattys Road had been part of a major route from Melbourne to Ballarat. The crossing of the road over Kororoit Creek has associations with both the nearby water reserve and the Rockbank Inn which began as an early 1850s goldrush wayside inn and was later used by the Beatty family as a residence for about 90 years. The cobblestone road pavement is also associated with this important crossing. (Criterion A)

As one of only a few extant timber bridges in Melton, the remnants of Beattys Bridge have the potential to yield information that could contribute to an understanding of how the construction of timber vehicular bridges evolved from the 1890s, when part of the extant bridge was probably constructed, through to circa 1930s when the superstructure of the bridge was likely changed. The cobbles located to the west of the bridge are one of only a few knapped or cobbled basalt roads that survive in the City of Melton. These roads, which were constructed in the late 19th and early 20th centuries, have the potential to yield information about early road construction in Victoria. (Criterion C)

The remnant structure of Beattys Bridge is of representative significance as a timber bridge with a longitudinal deck that became a standard type constructed by the Country Roads Board and municipal councils post-1930. The use of round, unhewn log stringers and corbels was common for road bridges that were constructed both during and after the 1890s depression. (Criterion D)

#### Primary source

City of Melton Heritage Assessments Project 2018: Findings, RBA Architects and Conservation Consultants (November 2018)

Appendix 1 Amendment Documentation - undated

MELTON PLANNING SCHEME

## **Tibbermore Statement of Significance**

Heritage	Tibbermore	PS ref	HO137
Place:	687 Hopkins Road, Truganina	no:	



#### What is significant?

The original basalt part of Tibbermore at 687 Hopkins Road, Truganina, which has been incorporated into the rear part of the building. It was built for Robert Henry Faragher, probably circa 1860s-1870s.

In addition, possibly the water tank, outbuildings, and other items in the vicinity of the main house may also date to an early phase/s of development at the site.

There are also sections of drystone walling which are significant and are included in the Mt Atkinson Dry Stone Wall Precinct (HO203).

The Federation period component of the house (front part) has some heritage value in its form, though it has been much altered. The house was enlarged in 1903 for Finlay McPhail. The alterations were probably due to damage sustained by a 1968 bushfire. The Federation period component has the potential to be more sympathetically presented or possibly reconstructed, if documentation survives or investigations are undertaken to reveal earlier detailing.

## How is it significant?

Tibbermore at 687 Hopkins Road, Truganina is of local historical and representative significance to the City of Melton.

## Why is it significant?

Tibbermore at 687 Hopkins Road, Truganina is historically significant for being an early basalt house. Although its date of construction has not been confirmed, it is likely to date to the 1860s or 1870s. It was one of a few such buildings, or remnants of buildings, which survive in the municipality and which are evocative of an early phase of European settlement in the area.

It has associations with Robert Faragher, an early occupant and prominent citizen in the district. He was probably living at the site by 1856 a few years after he emigrated from England. The Faragher family retained the property for nearly half a century. (Criterion A)

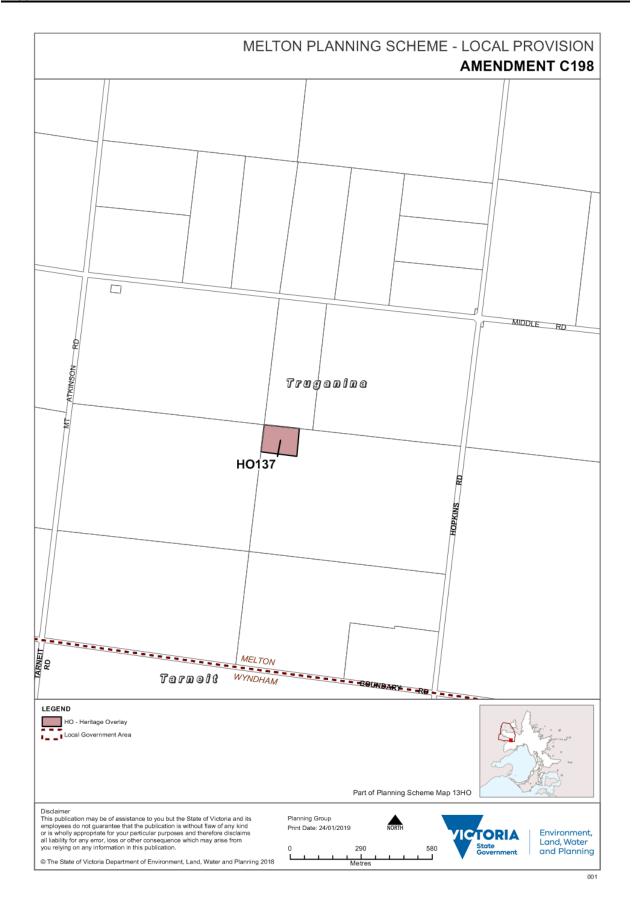
Tibbermore at 687 Hopkins Road, Truganina is of representative significance for incorporating a relatively intact, basalt component within a larger Federation period house, which although altered externally, retains its early 20th century form. (Criterion D)

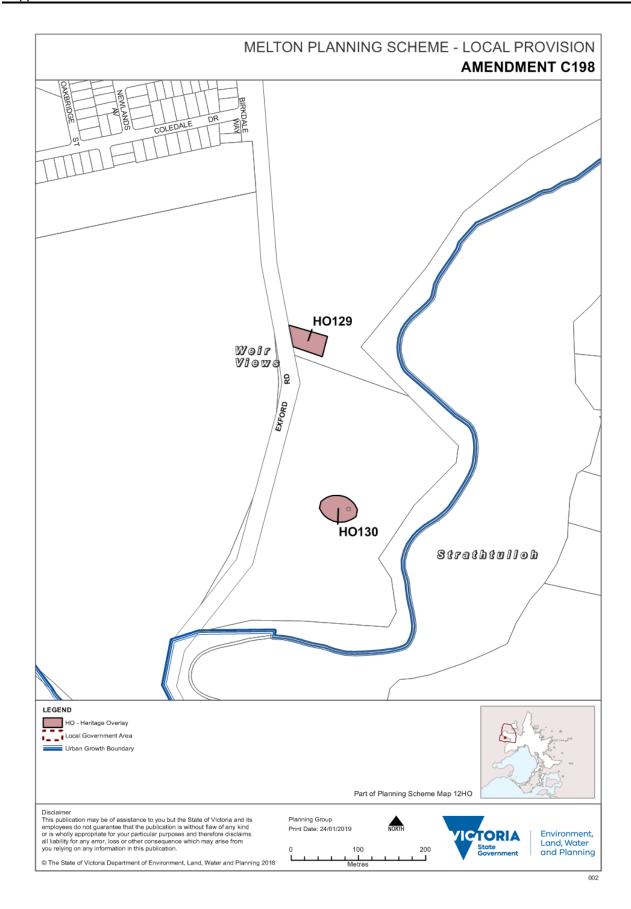
## Primary source

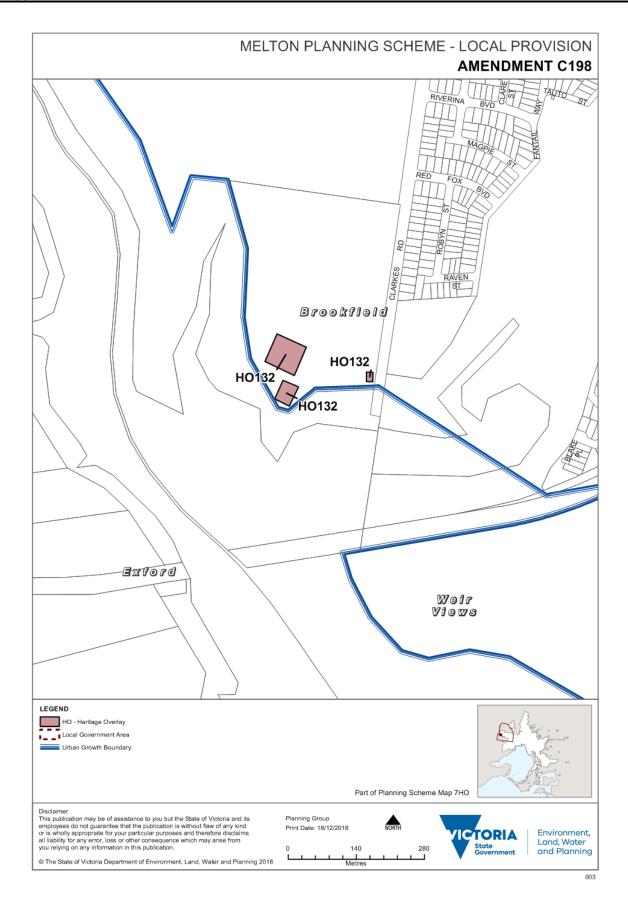
City of Melton Heritage Assessments Project 2018: Findings, RBA Architects and Conservation Consultants (November 2018)

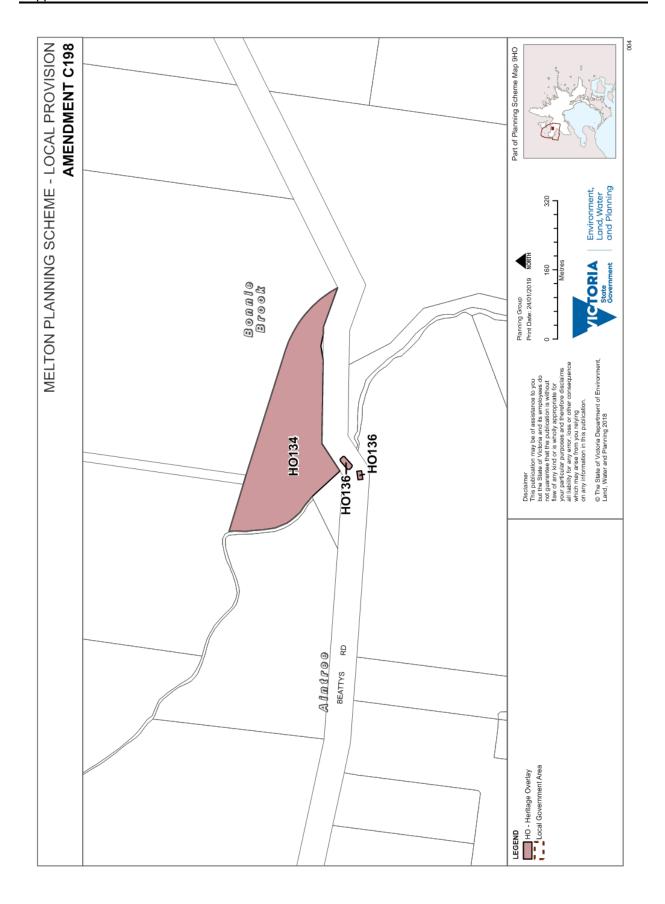
This document is an incorporated document in the Melton Planning Scheme pursuant to section 6(2)(j) of the Planning and Environment Act 1987

13



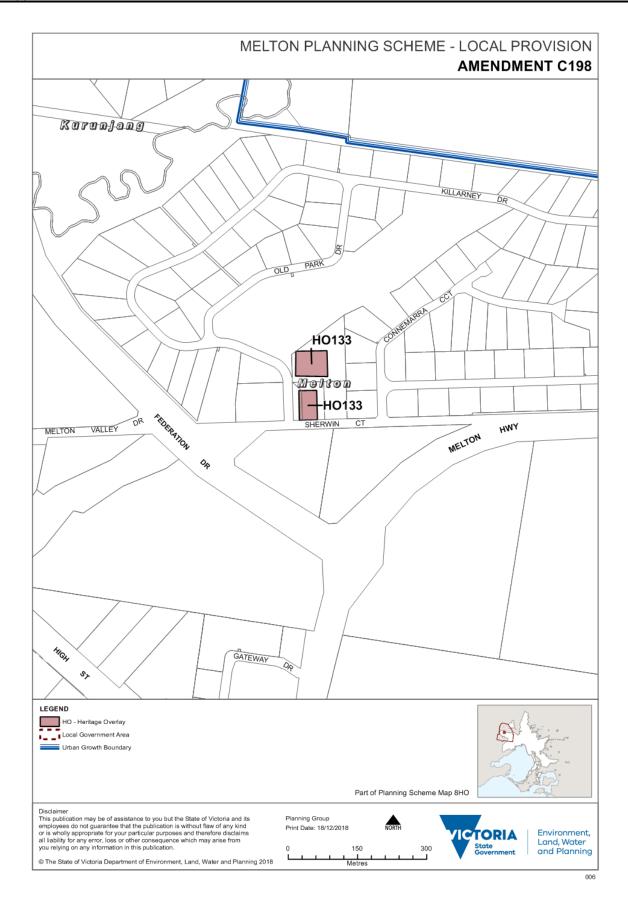








Appendix 1 Amendment Documentation - undated



Page 522

