512-514 HIGH STREET & 160 COBURIS POAD, MELTON VIC 2237

MELTON ELC

Item 12.22 Planning Application PA 2019/6489/1 - use and development of a childcare centre with associated landscaping, display of business of business identification signs, reduction in car parking, alteration of access to a road in a road zone (category 1), removal and variation of a sewer and drainage easement At 512 - 514 High Street and 160 Coburns Road, Melton

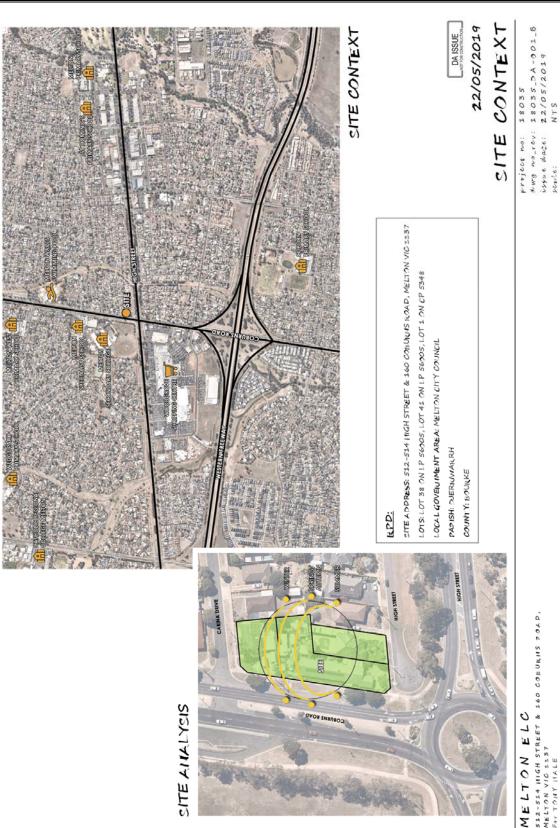
Appendix 2 Plans for the Proposal - dated 22 May 2019 and 6 June 2019

22/05/2019 COVERPA

DA ISSUE

VIEW FOOM COBURIS POLD

ME

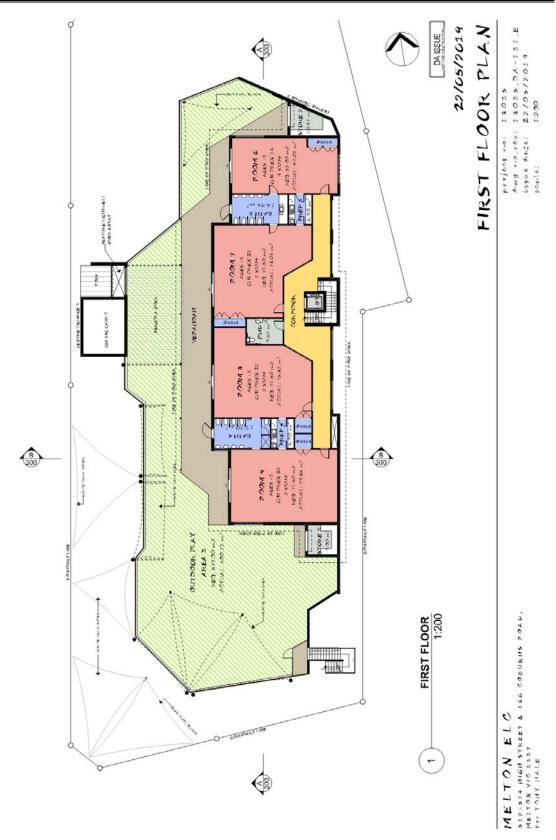


Item 12.22 Planning Application PA 2019/6489/1 - use and development of a childcare centre with associated landscaping, display of business of business identification signs, reduction in car parking, alteration of access to a road in a road zone (category 1), removal and variation of a sewer and drainage easement At 512 - 514 High Street and 160 Coburns Road, Melton



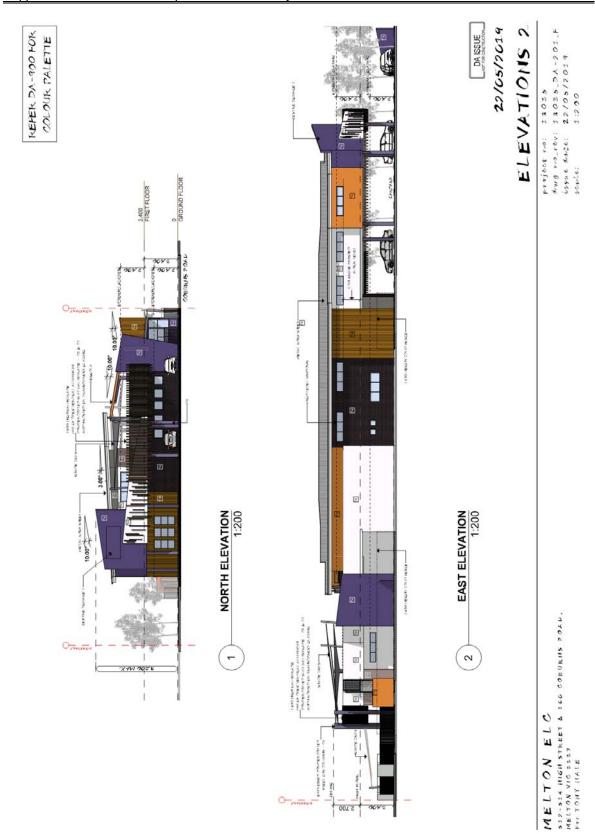


Item 12.22 Planning Application PA 2019/6489/1 - use and development of a childcare centre with associated landscaping, display of business of business identification signs, reduction in car parking, alteration of access to a road in a road zone (category 1), removal and variation of a sewer and drainage easement At 512 - 514 High Street and 160 Coburns Road, Melton

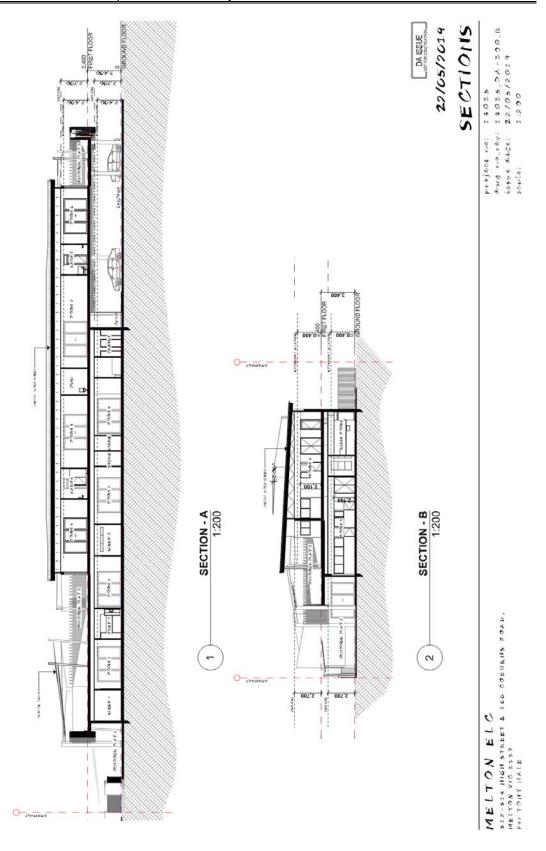


Item 12.22 Planning Application PA 2019/6489/1 - use and development of a childcare centre with associated landscaping, display of business of business identification signs, reduction in car parking, alteration of access to a road in a road zone (category 1), removal and variation of a sewer and drainage easement At 512 - 514 High Street and 160 Coburns Road, Melton





Item 12.22 Planning Application PA 2019/6489/1 - use and development of a childcare centre with associated landscaping, display of business of business identification signs, reduction in car parking, alteration of access to a road in a road zone (category 1), removal and variation of a sewer and drainage easement At 512 - 514 High Street and 160 Coburns Road, Melton



19 AUGUST 2019

Item 12.22 Planning Application PA 2019/6489/1 - use and development of a childcare centre with associated landscaping, display of business of business identification signs, reduction in car parking, alteration of access to a road in a road zone (category 1), removal and variation of a sewer and drainage easement At 512 - 514 High Street and 160 Coburns Road, Melton

Appendix 2 Plans for the Proposal - dated 22 May 2019 and 6 June 2019

VIEW FOOM HIGH STREET



## ARTIST'S IN PRESS

VIEW FROM CAPILLA DRIVE

### Page 264

19 AUGUST 2019

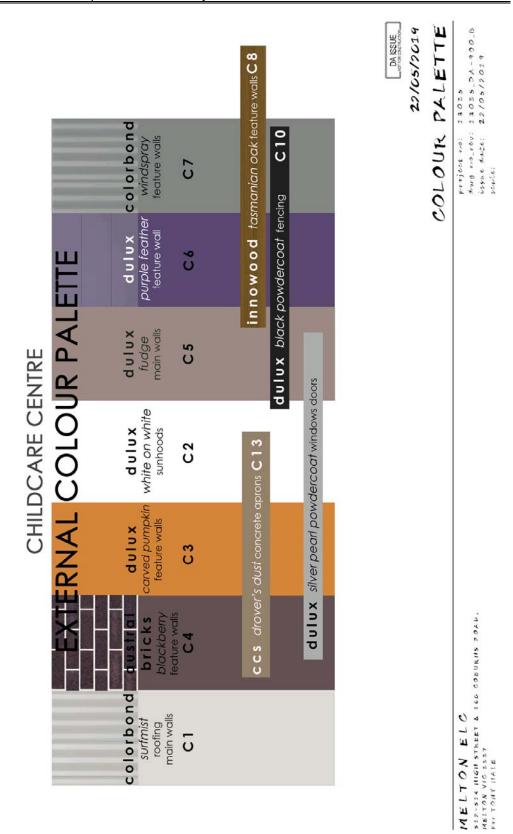
Item 12.22 Planning Application PA 2019/6489/1 - use and development of a childcare centre with associated landscaping, display of business of business identification signs, reduction in car parking, alteration of access to a road in a road zone (category 1), removal and variation of a sewer and drainage easement At 512 - 514 High Street and 160 Coburns Road, Melton

Appendix 2 Plans for the Proposal - dated 22 May 2019 and 6 June 2019

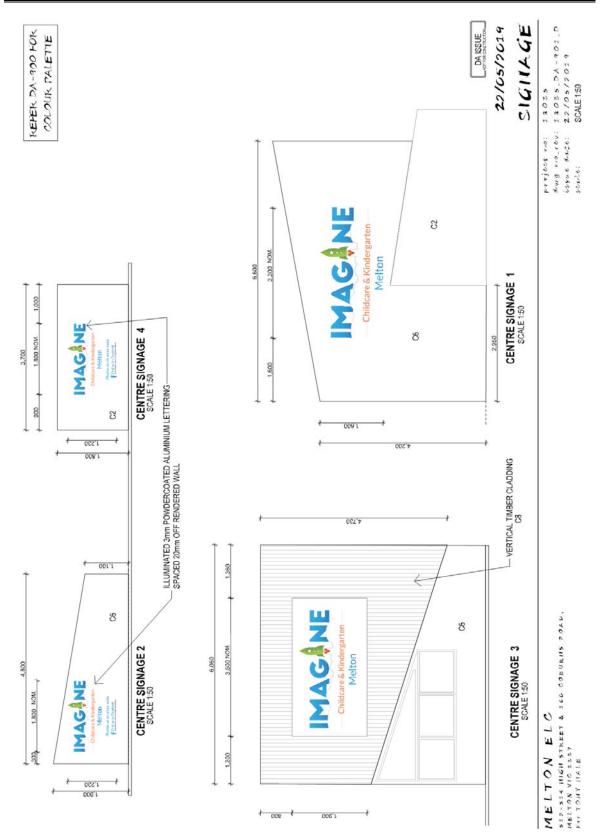


DA ISSUE

Page 265



Item 12.22 Planning Application PA 2019/6489/1 - use and development of a childcare centre with associated landscaping, display of business of business identification signs, reduction in car parking, alteration of access to a road in a road zone (category 1), removal and variation of a sewer and drainage easement At 512 - 514 High Street and 160 Coburns Road, Melton



Appendix 2 Plans for the Proposal - dated 22 May 2019 and 6 June 2019

### 512 - 514 HIGH STREET & 160 COBURNS ROAD MELTON - VICTORIA 3337

# LANDSCAPE INTENT PLAN

PRELIMINARY





### 19 AUGUST 2019

Item 12.22 Planning Application PA 2019/6489/1 - use and development of a childcare centre with associated landscaping, display of business of business identification signs, reduction in car parking, alteration of access to a road in a road zone (category 1), removal and variation of a sewer and drainage easement At 512 - 514 High Street and 160 Coburns Road, Melton



### 19 AUGUST 2019


Item 12.22 Planning Application PA 2019/6489/1 - use and development of a childcare centre with associated landscaping, display of business of business identification signs, reduction in car parking, alteration of access to a road in a road zone (category 1), removal and variation of a sewer and drainage easement At 512 - 514 High Street and 160 Coburns Road, Melton



### 19 AUGUST 2019

Item 12.22 Planning Application PA 2019/6489/1 - use and development of a childcare centre with associated landscaping, display of business of business identification signs, reduction in car parking, alteration of access to a road in a road zone (category 1), removal and variation of a sewer and drainage easement At 512 - 514 High Street and 160 Coburns Road, Melton

Appendix 2 Plans for the Proposal - dated 22 May 2019 and 6 June 2019



512 - 514 HIGH STREET & 160 COBURNS ROAD

SHRUB PLANTING PALETTE

GREEN SYNTHESIS DESIGN E: info@gsdesign.com.au oBox 8470 G.C.M.C. Bundall Qu 36 Lakefront Creatent, Varsity L. Queensland 4227. Australia

### 19 AUGUST 2019

Item 12.22 Planning Application PA 2019/6489/1 - use and development of a childcare centre with associated landscaping, display of business of business identification signs, reduction in car parking, alteration of access to a road in a road zone (category 1), removal and variation of a sewer and drainage easement At 512 - 514 High Street and 160 Coburns Road, Melton

Appendix 2 Plans for the Proposal - dated 22 May 2019 and 6 June 2019



TREE PALETTE

512 - 514 HIGH STREET & 160 COBURNS ROAD

RECOMMENDED PLANT SPECIES:



Callistemon citrinus









GREEN SYNTHESIS DESIGN 36 Lakefron Crescent, Varsity L. Queensland 4227, Australia

19 AUGUST 2019

Item 12.22 Planning Application PA 2019/6489/1 - use and development of a childcare centre with associated landscaping, display of business of business identification signs, reduction in car parking, alteration of access to a road in a road zone (category 1), removal and variation of a sewer and drainage easement At 512 - 514 High Street and 160 Coburns Road, Melton

PLAN OF VARIATION & REMOVAL OF EASEMENT				EDITION 1				
Location of I	_and							
Parish: DJERR	IWARRH							
Township: MEL	TON		- 1					
Section: -			- 1					
Crown Allotmen	t: 58 (PART)		- 1					
Crown Portion:	16 (PART)		- 1					
Title References	3		- 1					
C/T VOL 092	51 FOL 793		- 1					
_ast Plan Refer	ence: CP 105348							
Postal Address: at time of subdivisi								
MGA Co-ordinal (of approx centre of in plan)	tes: E: 285 600	Zone 55 GDA 94						
			Easement I	Informa	tior	n		
LEGEND: Appurtenant Easement E - Encumbering Easement							asement (Road)	
Easement Reference	Purpose	Width (Metres)	Origin				Land Benefited/In Favour Of	
BL	Drainage	1.83	LP 50	LP 56005			Lots on LP 56005	
			Notat	ions	_			
Grounds for re	moval: g permit no.							
	Smith Land Surveyors Pty Ltd Office - 1/20 F jurn Street South Geolong Vic. 3220 P (0:03 5222 12:34 F (0:03 5223 344) E surveyig/smithls.com.au	SURVEYOR	RS FILE REF:	F-1000000000		P ham Smith	ORIGINAL SHEET SIZE: A3	SHEET 1 OF 2

