

ROAD ZONE GATEGORY 1 (RDZ1) BLIC USE ZONE CAL GOVERNMENT (PUZ6) PARK AND RECREATION ZONE (PPRZ)



isclaimer 8. Use: his publication may be of assistance to you but the State of Victoria, Melton it? Council and its employees do not guarantee that the publication is ithout flaw of any kind or is wholly appropriate for your particular purpose and therefore disclaims all liability for any error, to so other consequence

ata Source: lelton City Council, Contains Vicmap information The State of Victoria



sion: GDA1994, MGA z55 Scale 1:1000

24-26 Reserve Rd

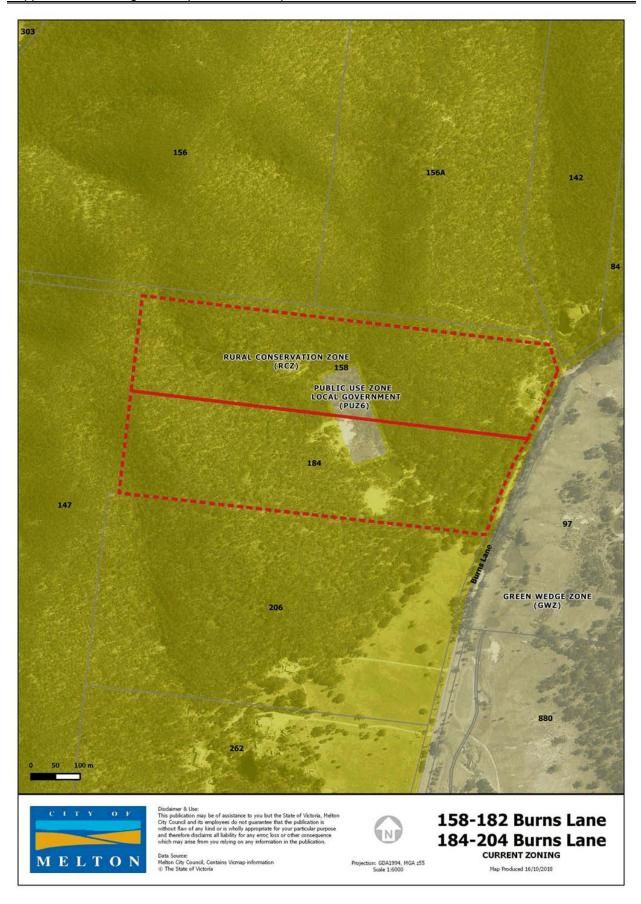
Map Produced 22/10/2018

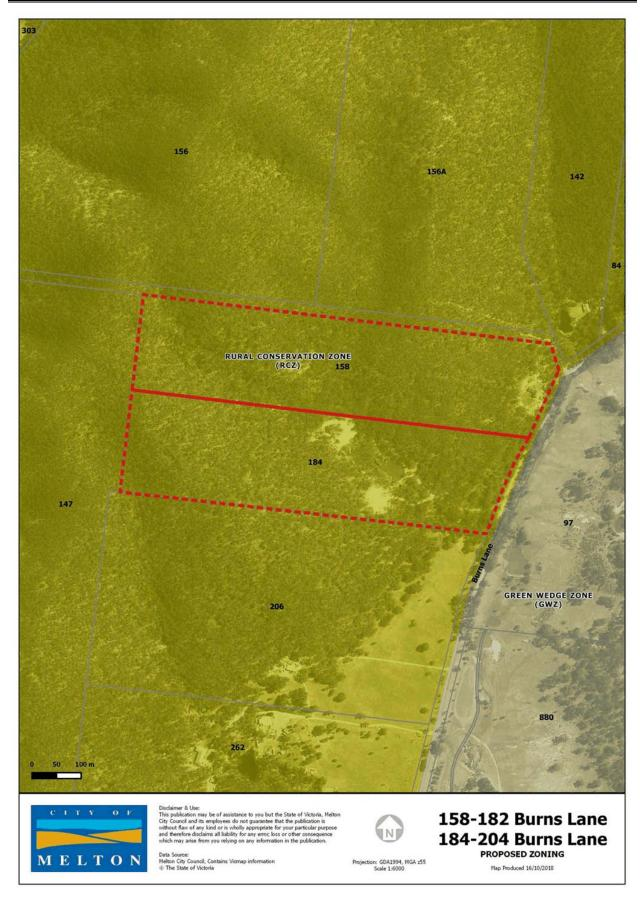


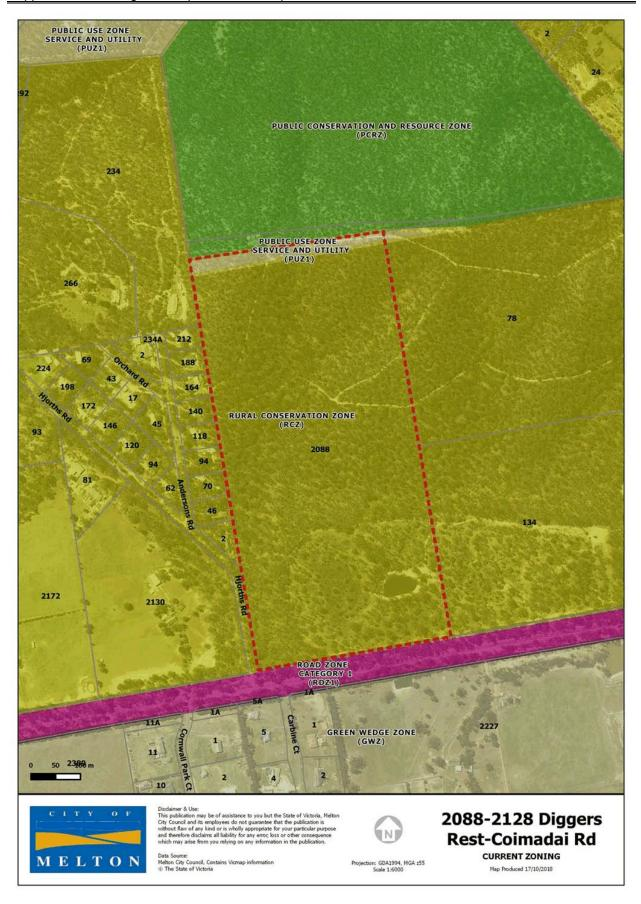












Appendix 1 Existing and Proposed Zone Maps - undated PUBLIC USE ZONE SERVICE AND UTILITY (PUZ1) PUBLIC CONSERVATION AND RESOURCE ZONE (PCRZ) 234 PUBLIC USE ZONE SERVICE AND UTILITY (PUZ1) 78 234A 188 164 RURAL CONSERVATION ZONE (RCZ) 140 146 118 120 2088 70 2172 2130

ROAD ZONE CATEGORY 1 (RDZ1)

2



11

10

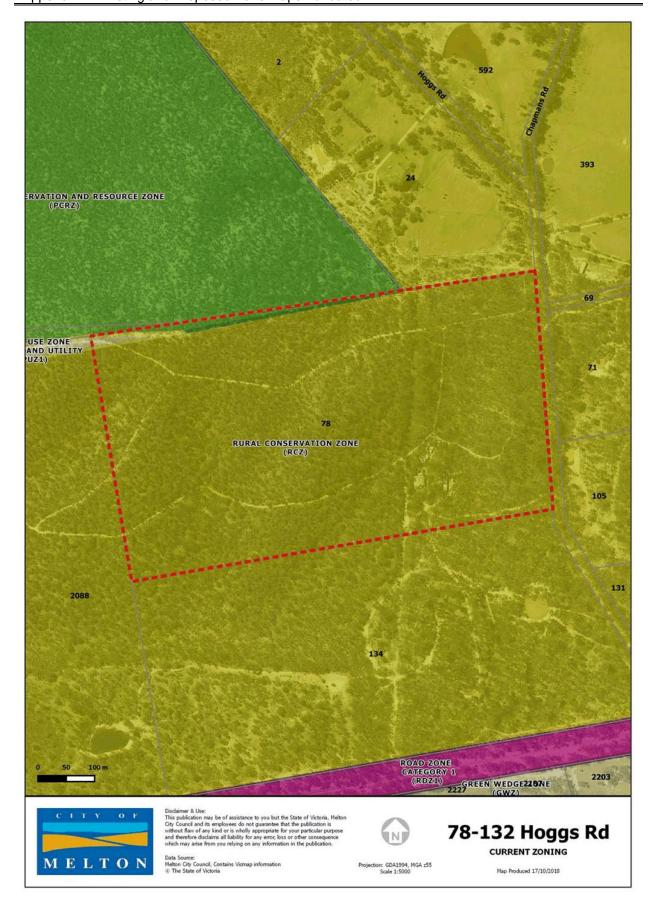


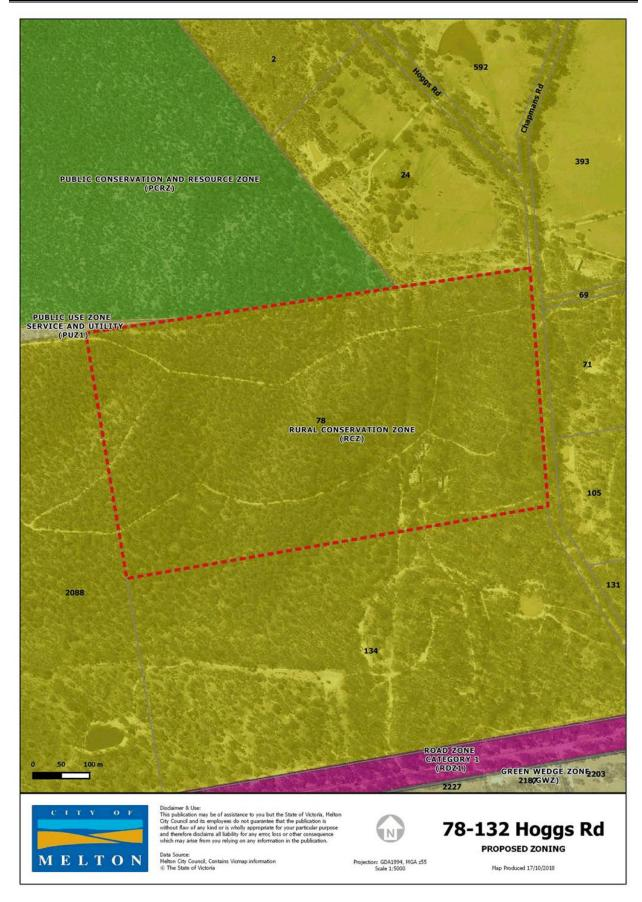
GREEN WEDGE ZONE (GWZ)

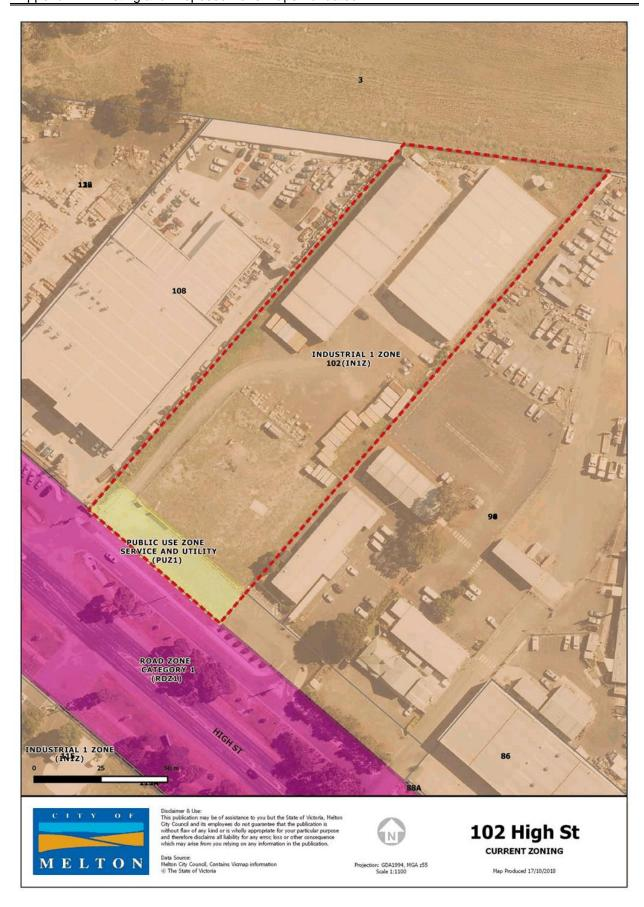
2088-2128 Diggers Rest-Coimadai Rd PROPOSED ZONING

2227

Map Produced 17/10/2018

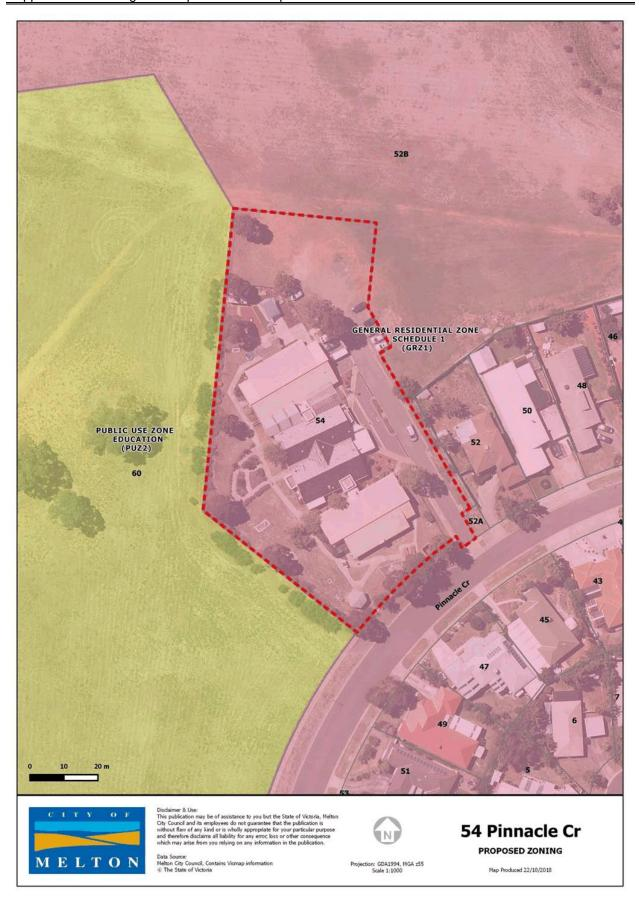


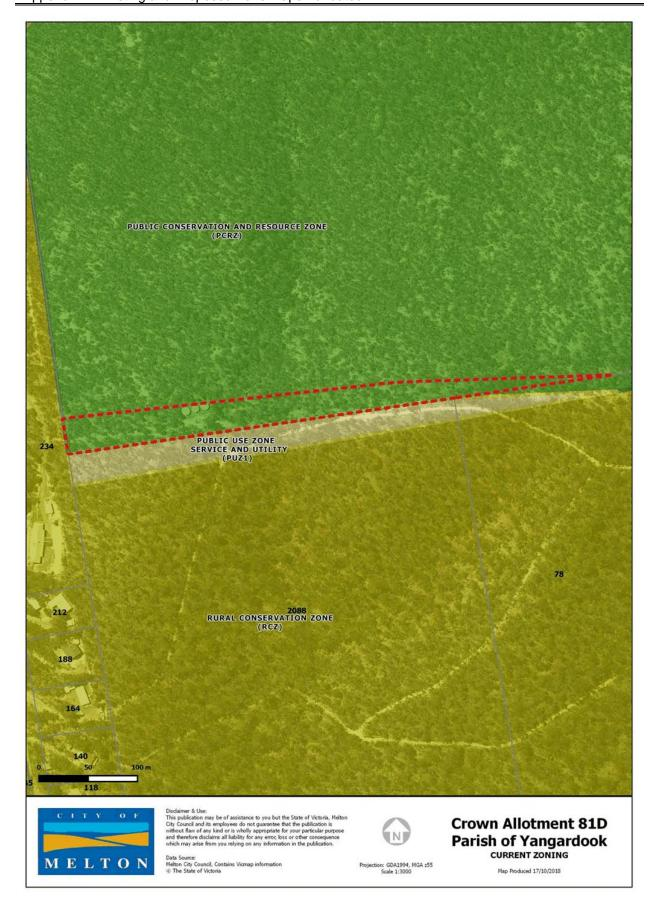












Item 12.10 Planning Scheme Amendment C190 - Anomalies Amendment Appendix 1 Existing and Proposed Zone Maps - undated PUBLIC CONSERVATION AND RESOURCE ZONE (PGRZ) PUBLIC USE ZONE SERVICE AND UTILITY (PUZ1)







Crown Allotment 81D Parish of Yangardook PROPOSED ZONING

Map Produced 17/10/2018

